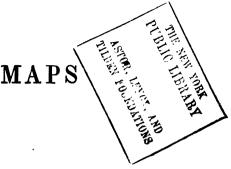
Great Bietain. India Office



# CATALOGUE OF MAPS

A

OF THE

# BRITISH POSSESSIONS IN INDIA

AND

# OTHER PARTS OF ASIA.

PUBLISHED BY ORDER OF HER MAJESTY'S SECRETARY OF STATE FOR INDIA IN COUNCIL.

LONDON:

SOLD BY W. H. ALLEN AND CO., 13, WATERLOO PLACE ; EDWARD STANFORD, 6, CHARING CROSS : HENRY S. KING AND CO. (LATE SMITH, ELDER & Co.,) 65, CORNHILL.

1870.

MB



۰.

# NOTE.

For the purpose of displaying the extent to which the contents of this Catalogue illustrate the geography of India, it has been arranged according to the actual divisions under which the Government is now conducted. Various gaps occur, which the surveying establishments under Colonel H. L. Thuillier, R.A., Surveyor General of India, are rapidly filling up. To give a complete statement of the classification, the following synopsis is introduced, supplying at once a key to the political divisions of India, and to the arrangement of the Catalogue.

The spelling of the names of places in the headings of the Catalogue is in accordance with Thornton's Gazetteer of India, for the sake of facilitating reference to that work, as it is the only one of the kind in print. The spelling of names in the titles of the maps is copied from the actual titles for the purpose of identification. This explanation is due to the variations of spelling which will be doubtless observed.

A list of the publications of the Geological Survey of India is appended. They are sold in London by Messrs. Williams and Norgate, Henrietta Street, Covent Garden. The only maps issued at present by the Geological Survey, accompany the "Memoirs;" but the commencement of a Geological edition of the Indian Atlas is about to be published.

The Maritime Charts formerly published by the Indian Government, are now issued by the Hydrographer of the Admiralty. They are therefore included in the Catalogue of the Admiralty Charts.

(5968.)

A 2

# CONTENTS

#### AND KEY TO THE DIVISIONS OF INDIA.

1 THE INDIAN ATLAS, with an Index Map.

2. THE TRIANGULATION OF INDIA.

3. GENERAL MAPS OF INDIA.

#### 4.

THE DIVISIONS OF INDIA-THE THREE PRESIDENCIES.

#### I.

#### THE PRESIDENCY OF BENGAL.

Now including 13 lieutenant-governments, agencies, &c., under the Governor-General in Council, viz. :-

#### I.-THE LOWER PROVINCES.

In eight regulation and three non-regulation provinces, besides native principalities; viz. :-

# THE REGULATION PROVINCES.

### 1. Bhagulpore Province.

Districts.	Sudder Towns.
1. Bhagulpore -	- Bhagulpore.
2. Monghyr -	- Monghyr. - Purneah.
3. Purneah	- Purnesh.

4. Sonthal Purgunnahs Rajmahal.

#### 2. Burdwan Province.

2. 3. 4.		- - -	Been Bur Hoo	coorah. bhoom. dwan. gly. napore.
•.	arianaporo		-	

#### 3. Chittagong Province.

- 1. Bulloah - Noacolly.
- 2. Chittagong -- Chittagong.
- 3. Chittagong Hills.
- 4. Tipperah - Comilla.

# I. The Lower Provinces—continued.

4. Cuttack (Orissa) Province. Districts. Sudder Towns. 1. Balasore - Balasore. 2. Cuttack - Cuttack. 3. Pooree - Pooree.

#### 5. Dacca Province.

- 1. Backergunje 2. Cachar -- Burrisol. - Silchar. 3. Dacca - Dacca. - Furcedpore. 4. Fureedpore -5. Mymensing -6. Silhet -- Nusseerabad.
  - Silhet.

#### 6. Presidency Province.

- 1. Jessore - Jessore.
- 2. Nuddea - Kishnugur.
- 3. Sunderbuns.
- 4. Twenty-four Pergun- Alipore. nahs.
- 7. CALCUTTA, the seat of the Viceroy, and also of the Lieutenant-Governor.

#### 7. Patna Province.

1. Gayah (Behar)	- Gayah.
2. Patna -	- Patna.
3. Sarun -	- Chupra.
4. Shahabad -	- Arrah.
5. Tirhoot -	- Mozufferpore.

## 8. Rajshaye Province.

1. Bograh -	- Bograh.
2. Dinagepore -	- Dinagepore.
3. Maldah -	- Maldah.
4. Moorshedabad	- Moorshedabad.
5. Pubna -	- Pubna.
6. Rajshaye -	- Rampore-Bauleah
7. Rungpore -	- Rungpore.

#### THE THREE NON-REGULATION PROVINCES.

#### 1. Assam Province.

1. Camroop -	- Gowhatty.
2. Cossyah and	ynteea Cherrapoonjee.
Hills.	
3. Durrung -	- Tezpore.
4. Luckimpore	- Luckimpore.
5. Naga Hills -	- Samagooting.
6. Nowgong -	- Nowgong.
7. Seebsagur -	- Seebsagur.

# CONTENTS.

•

Presidency of Be	ngal-continued.
I. The Lower Provinces—continued.	I. The Lower Provinces-continued.
2. Chota Nagpore Province.	3. Muneepore.
Districts. Sudder Towns.	Capital town of the same name.
1. Chota Nagpore - Ranchee.	4. Sikkim.
2. Hazareebagh - Hazareebagh.	
3. Lohardugga. 4. Maunbhoom - Pooralia.	Capital town, Tumloong.
5. Singbhoom Chaibassa.	5. Tipperah Hills.
6. (Palamow) - Palamow.	Capital town, Agartalla.
Also the Chota Nagpore Mehals inserted below.	
	II.—THE NORTH-WEST PROVINCES.
3. Cooch-Behar Province.	In five regulation and three non-regulation provinces; also three native principalities;
1. Cooch-Behar - Cooch-Behar. 2. Darjeeling Darjeeling.	viz. :
3. Goalpara and East Goalpara.	<b>REGULATION PROVINCES.</b>
Dooars.	1. Agra Province.
4. Garrow Hills. 5. Western Dooars - Mynagurree.	Districts. Sudder Towns.
	1. Agra Agra.
THE NATIVE PRINCIPALITIES OF THE	2. Etawah Etawah.   3. Eytuh Eytuh.
Lower Provinces.	4. Furruckabad - Furruckabad.
Including-1, the Chota Nagpore Mehals;	5. Muttra Muttra.
2, the Cuttack Mehals; 3, Muneepore; 4,	6. Mynpooree Mynpooree.
Sikkim; 5, Tipperah Hills.	2. Allahabad Province.
1. The Chota Nagpore Mehals.	1. Allahabad ALLAHABAD.* 2. Banda Banda.
Principality. Capital Town.	2. Banda Banda. 3. Cawnpore Cawnpore.
1. Bhokar Janakpoor.	4. Futtypore Futtypore.
2. Bonie Bonie. 3. Dhalbhoom Ghatsila.	5. Humeerpore - Humeerpore. 6. Jounpoor Jounpoor.
4. Gangpoor Suadi.	6. Jounpoor Jounpoor. * The seat of the LieutGovernor.
5. Jushpoor Jushpoornagur.	
6. Korea Andula. 7. Odeipore Odeipore.	3. Benares Province.
8. Sarunda.	1. Azimgurh Azimgurh. 2. Benares Benares.
9. Seraikela Seraikela.	3. Bustee Bustee.
10. Sirgooja.	4. Ghazeepore Ghazeepore.
2. The Cuttack Mehals.	5. Goruckpore - Goruckpore. 6. Mirzapore - Mirzapore.
Angool (Ongul, Ungool) Ongul. Autgur Autgur.	4. Meerut Province.
Autmallik (Atmulik) - Hondapa.	
Boad Boad.	1. Allyghur Allyghur. 2. Boolundshuhur - Boolundshuhur.
Borumba (Bodumba) - Bodumba. Dhenkanaul (Denkanal) Denkanal.	3. Dehra Doon - Dehra Doon.
Duspulla (Daspala) - Daspala.	4. Meerut Meerut. 5. Mozuffurnugger - Mozuffurnugger.
Hindole (Indole) - Indole.	5. Mozuffurnugger - Mozuffurnugger. 6. Suharunpore - Suharunpore.
Kundiapurra (Khanda- Khandapada. pada).	5. Rokilcund Province.
Koonjerry (Koenjur) - Koenjur.	1. Bareilly Bareilly.
Lahara (Lahada) - Lahada.	2. Bijnour - Bijnour.
Mohurbunge Barrapudda. Neelgur (Nilgiri) - Nilgiri.	3. Budaon Budaon.
Nursingpoor (Narsing- Narsingpoor.	4. Moradabad Moradabad. 5. Shahjehanpore - Shahjehanpore.
poor).	5. Shahjehanpore - Shahjehanpore. 6. Terrai pergunnahs.
Nyagur Nyagur. Runpoor (Ranapoor) - Ranapoor.	
Sokinda Sokinda.	Non-Regulation Provinces.
Talcheer Talcheer. Tiggmeh (Tiginia) - Tiginia	1. Ajmere and Mairwarra.
Tiggreah (Tigiria) - Tigiria.	Sudder town, Ajmere.

.

#### CONTENTS.

#### II. The North-West Provinces-continued. 2. Jhansi Province. Districts. Sudder Towns. 1. Jaloun - Jaloun. 2. Jhansi - Jhansi. 3. Lullutpore -- Lullutpoor. 3. Kumaon Province. 1. British Gurhwal - Srinuggur. 2. Kumaon - Almora. • NATIVE PRINCIPALITIES. 1. Gurhwal - Teeree. 2. Rampore - Rampore. 3. Shahpoora. III.-OUDE. In four divisions or provinces. 1. Cheetapoor Division. 1. Cheetapoor -- Cheetapoor. 2. Hurdoee - Hurdoee. 3. Kheeree - Kheeree. 2. Fyzabad Division. - Buraech. 1. Buraech -- Fyzabad. - Gondah. 2. Fyzabad 3. Gondah 3. Lucknow Division. 1. Barabunkee -- Barabunkee. 2. Lucknow - LUCKNOW.\* 3. Unao - Unao. -\* The seat of the Chief Commissioner. 4. Roy Bareilly Division. - Pertabgurh. 1. Pertabgurh -2. Roy Bareilly 3. Sultanpoor -- Roy Bareilly. - Sultanpoor. IV.-THE PUNJAB. In ten divisions or provinces, and native principalities. 1. Amritsir Division. 1. Amritsir - Amritair. 2. Goordaspore - Goordaspore. 3. Sealkote - Sealkote. 2. Delhi Division. 1. Delhi - Delhi. 2. Goorgaon 3. Kurnal - Goorgaon. . - Kurnal. • 13. Narbah 14. Putteeala 3. Derajat Division. 15. Sirmour 1. Bunnoo - Bunnoo. 16. Sukhet 17. Tak -. Dera Ghazee Khan - Dera Ghazee Khan. 2. Dera Ismail Khan - Dera Ismail Khan.

# Presidency of Bengal-continued.

5 cm		•	
-	IV.	Punjab-	-continued.
• 4. Hissar Division.			
	Districts.	110000	Sudder Towns.
1			
1.	Bhuttiana	-	- Sirsa.
2	Hissar (Hu Rohtuck	(100alla)	- Rohtuck.
υ.			
	5	Julinder	Division.
1.	Hoshiarpur	•	- Hoshiarpur.
2.	Julinder	-	- Julinder.
3.	Kangra	•	- Kangra.
	Sub-	districts	of Kangra.
	Kooloo	-	- Sultanpoor.
	Lahoul	-	- Tandee.
	Spiti	-	- Dankur.
	-	Labore	Division.
1		1144010	
9	Ferozpore Gujuru Wa	-	- Ferozpore. - Gujuru Walla.
3	Lahore		- LAHORE.*
		- 	
	- I De seat o	I TUG TU	eutenant-Governor.
	7.	Mooltan	Division.
1.	Jhung	-	- Jhung.
2.	Montgomer	7	- Montgomery.
З.	Mooltan	-	- Mooltan.
4.	Mozuffergu	. <b>h</b>	- Mozufferghur.
	8. 1	Peshaww	Division.
1.	Huzara	-	- Hurreepoor.
2	Kohat	-	- Kohat.
3.	Peshawur	-	- Peshawur.
		unul Din	de Division.
1.	Guzerat Jhelum	-	- Guzerat. - Jhelum.
2.	Perrul Dind	-	- Rawul Pinde.
⊿.	Rawul Pind Shahpore		- Shahpore.
ч.		-	
_		Umball	a Division.
1.	Loodiana	•	- Loodiana.
2.	Simla	-	- Simla.
З.	Umballa	-	- Umballa.
N.	Darwa		na man Dave a
INA			ES IN THE PUNJAB.
_	Principaliti		Chief Towns.
1.	Bahawulpon	<b>10</b>	- Bahawulpore.
2.	Belaspore	•	- Belaspore. - Rampoor.
3.	Bussahir	-	- Rampoor.
4.	Chamba	•	- Chamba.
<b>р</b> .	Dadree	-	- Dadree.
<b>9</b> .	Fureedkote	-	- Fureedkote.
6	Jheend	-	- Jheend. - Narnool.
a.	Jhujhur Kencorthell	-	- Itariiooi.
10	Kapoorthell Loharoo		- Kapoorthella. - Loharoo.
ii.	Mulair Kot	ela	- Kotela.
12	Mundi		- Mundi.
13	Narbah	-	- Narbah.
14	Duttoesle		- Iverball.

- Puttecala.
- Nahun. - Sukhet.
- Tak.

6

3

Digitized by Google

.

Presidency of Be	ngal—continued.
V. CASHMERE.	VII. Indore Agency-continued.
In five divisions.	Principalities. Capitals.
Districts. Sudder Towns.	9. Myhir Myhir. 10. Nagound Nagound. 11. Oorcha Tehree.
1. Balti Iskardoh.	11. Oorcha Tehree.
2. Cashmere Sirinagur. 3. Jamoo JAMOO.*	12. Punnah Punnah.
4. Kishtawar Kishtawar.	13. Sohawul Sohawul. 14. Sumpter Sumpter.
5. Laduk Leh.	14. Sumpter Sumpter.
	2. Malwa.
* The seat of the Maharajah.	
	1. Ali Rajpore.
VI. RAJPOOTANA.	2. Bhopal. 3. Burwanee.
	4. Dewas, in three detached parts :
1. Bhurtpore Agency.	1. Alote.
Bhurtpore Bhurtpore.	2. Dewas.
9 Hangatas Agamau	3. Saringpore.
2. Haraotee Agency.	5. Dhar.
Principalities. Chief Towns.	6. Gwalior, in ten detached parts :
1. Boondee Boondee.	1. Gwalior (Scindia's capital).
2. Kotah Kotah.	2. Bhojpoor.
3. Jhallawar Jhalra Patun.	3. Neemuch.
4. Meena Kherar.	4. Mundesor.
3. Jyepore Agency.	5. Oojein.
Jyepore - Jyepore.	6. Dectaun. 7. Bancaneer.
• Jeporo	8. Amjherra.
4. Marwar Agency.	9. Dohud.
Joudpore Joudpore.	10. Godra and Champaneer in Bombay
E Managan Assessed	Presidency.
5. Meywar Agency.	7. Indore, in seven detached parts :
1. Banswarra Banswarra.	1. Indore (Holkar's capital).
2. Dongurpore Dongurpore.	2. Kurgaon.
3. Oodeypore (Meywar) Oodeypore.	3. Dhi.
4. Purtabgurh Purtabgurh.	4. Mehedpore.
6. Rajpootana Agency.	5. Rampoora. 6. Sonnel.
l. Alwur Alwur.	7. Zeerapore.
2. Beekaneer Beekaneer.	8. Jabooah.
3. Dholpore Dholpore.	9. Jowra.
4. Jessulmere - Jessulmere.	10. Omutwarree or Nursinghgurh and Ram-
5. Kerowlee Kerowlee.	gurh.
6. Kishenghur Kishenghur.	11. Rutlam.
7. Tonk Tonk.	3. Rewah.
7. Serohee Superintendency.	Chief town, Rewah.
Serohee Serohee.	····
	VIII. THE CENTRAL PROVINCES.
VII. INDORE AGENCY.	In five divisions or provinces, and fifteen native principalities.
Consists of native principalities, which may	1. Chutteesghur Division.
be grouped as follows :	Districts. Sudder Towns.
1. Bundelcund.	1. Beelaspore Belaspore.
Principalities. Capitals.	2. Ryepore Ryepore.
	3. Sumbulpore Sumbulpore.
1. Ajygurh Mahewa. 2. Bijawar Bijawar.	

#### 1. Bundelcund.

Principalitie	s. Capitals.
1. Aivgurh	Mahewa.
1. Ajygurh 2. Bijawar	Bijawar.
3. Churkaree	Churkaree.
4. Chutterpore	Chutterpore.
5. Dutteah	Dutteah.
6. Gorihar	- Gorih <b>a</b> r.
7. Jusso	Ju <b>ss</b> o.
8. Kotee	Kotee,

- Belaspore.
  Ryepore.
  Sumbulpore.

# 2. Jubbulpore Division.

- 1. Dummow -2. Jubbulpore -3. Mundlah -4. Saugor -5. Seuni -- Dummow. - Jubbulpore. - Mundlah. - Saugor. - Seuni,
  - - - Digitized by Google

#### CONTENTS.

# Presidency of Bengal-continued.

	Freeldency of Be
VIII. The Central Pr	covinces—continued.
3. Nagpore	
Districts.	Sudder Towns.
1. Balaghat -	- Boorha.
	- Bundwara.
3. Chandah -	- Chandah.
Ghurchorolee, sub	
4. Nagpore -	- NAGPORE.*
5. Wurda -	- Wurda.
* The seat of the Ch	nief Commissioner.
· · · · · · · · · · · · · · · · · · ·	
4. Nerbudd	
1. Baitool -	- Baitool.
2. Chindwarra -	- Chindwarra.
3. Hoshungabad	- Hoshungabad.
4. Nemaur -	- Aseerghur. - Nursingpore.
5. Nursingpore	- Nursingpore.
5. Upper (	
o. Opper (	
IX. BERAR, or the	Hyderahad Assigned
Distri	
In two di	
1. East	Berar. - Ellichpoor. - Oomrawuttee. - Woon.
1. Ellichpoor	- Ellichpoor.
2. Oomrawuttee	- Oomrawuttee.
3. Woon -	- Woon.
2. West	
l. Akola -	- Akola.
2. Booldanah -	- Booldanah.
3. Bassim -	- Bassim.
W INVDODI	ACIENCE
X. JEYPORE	AGENCI.
Including three nat	ave principalities.
1. Bodogoda -	- Bodogoda.
2. Chinna Kimedy	- Poramari.
1. Bodogoda - 2. Chinna Kimedy 3. Jeypore -	- Jeypore.
XI. HYDERABAD,	the Nizam's Govern-
me	
It is reported to be provinces, but the info and therefore the follow	now divided into five
provinces, but the info	ormation is imperfect,
and therefore the follo	wing list of circars or
districts can only be giv	en under one alphabet.
Circars.	Chief Towns.
1. Amrabad -	- Amrabad.
2. Aurungabad	- Aurungabad.
3. Baythulwaddy	- Baythulwaddy. - Beder.
4. Beder -	
5. Bheer	- Bheer.
6. Bhoonageer -	- Bhoonageer.
7. Darroor -	- Darroor.
8. Daverconda -	- Daverconda.
9. Eilgundell -	- Eilgundell.
10. Ghunnapoora	- Ghunnapoora.
11. Golconda -	- HYDERABAD,*
12. Indoor -	- Indoor.
13. Jaulnapore -	- Jaulna.
14. Koilconda -	- Koilconda.
15. Koolburga -	- Koolburga.
* The seat of	the Nizam.

gal-continued.			
XI. Hyderabad—continued.			
Circars.	Chief Towns.		
16. Kowlass -			
17 Kullienee	- Kowlass. - Kulliance.		
17. Kullianee -			
18. Kummummett 19. Mahore -	- Kummummett. - Mahore.		
20 Madduak	- Madduck.		
20. Medduck - 21. Moodgul -	- Moodgul.		
22. Mulkair -	- Mulanin		
23 Mullengoon	- Mulgair. - Mullangoor.		
23. Mullangoor - 24. Nandair -	- Munangoor.		
25 Nelgoondah	- Nandair. - Nelgoondah.		
25. Nelgoondah - 26. Nuldroog -	- Nuldroog.		
27. Oodgheer	- Oodgheer.		
27. Oodgheer - 28. Owsa -	- Owsa.		
29. Pangull	- Pangull.		
30. Patree -	- Patree.		
31. Purrainder -	- Purrainder.		
32. Pyton -	- Pyton.		
33. Raichoor -	- Raichoor.		
34. Ramgeer -	- Ramgeer.		
35. Suggur -	- Suggur.		
36 Wammanl	- Warungul.		
36. Warungul - 37. Yedagerry -	- Yedagerry.		
37. Iedagerry -	- Iouagerry.		
XII. MY	YSORE.		
In three Divisio			
1. Astagra			
Districts.	Chief Towns.		
l. Hassan -	- Hassan.		
2. Mysore -	- Mysore.*		
* The seat of the H	lajah and the British		
Residency.			
	r Division.		
	- Chittledroog.		
1. Chittledroog 2. Cuddoor -	- Chickmoogloor.		
2. Cuudoor -	- Sheemoga.		
3. Sheemoga -			
3. Nundydro	og Division.		
1. Bangalore -	- Bangalore.		
2. Colar -	- Colar.		
3. Toomcoor -	- Toomcoor.		
COC	DRG.		
Is a distinct British I	District under the Ohiof		
Commissioner at Myso			
	The chief town is		
	re. The chief town is		
Mercara.	re. The chief town is		
Mercara.	H BURMAH.		
Mercara. XIII. BRITIS	re. The chief town is H BURMAH.		
Mercara. XIII. BRITIS In three 1	re. The chief town is H BURMAH. Provinces.		
Mercara. XIII. BRITIS In three 1 1. Aracan	re. The chief town is H BURMAH. Provinces. Province.		
Mercara. XIII. BRITIS In three 1 1. Aracan 1. Akyab -	re. The chief town is H BURMAH. Provinces. - Province. - Akyab.		
Mercara. XIII. BRITIS In three 1 1. Aracan 1. Akyab 2. Ramree	re. The chief town is H BURMAH. Provinces. - Province. - Akyab. - Kyouk Phyco.		
Mercara. XIII. BRITIS In three 1 1. Aracan 1. Akyab - 2. Ramree - 3. Sandoway -	re. The chief town is H BURMAH. Provinces. - Akyab. - Kyouk Phyco. - Sandoway.		
Mercara. XIII. BRITIS In three 1 1. Aracan 1. Akyab - 2. Ramree - 3. Sandoway -	re. The chief town is H BURMAH. Provinces. - Akyab. - Kyouk Phyco. - Sandoway.		
Mercara. XIII. BRITIS In three 1 1. Aracan 1. Akyab 2. Ramree 3. Sandoway 2. Pegu	re. The chief town is H BURMAH. Provinces. - Akyab. - Kyouk Phyoo. - Sandoway. Province.		
Mercara. XIII. BRITIS In three 1 1. Aracan 1. Akyab 2. Ramree 3. Sandoway 2. Pegu 1. Bassein -	re. The chief town is H BURMAH. Provinces. Province. - Akyab. - Kyouk Physoo. - Sandoway. Province. - Bassein.		
Mercara. XIII. BRITIS In three I 1. Aracan 1. Akyab 2. Ramree 3. Sandoway 2. Pegu 1. Bassein 2. Myangoung	re. The chief town is H BURMAH. Provinces. Province. - Akyab. - Kyouk Phyoo. - Sandoway. Province. - Bassein. - Myangoung.		
Mercara. XIII. BRITIS In three I 1. Aracan 1. Akyab 2. Ramree 3. Sandoway 2. Pegu 1. Bassein 2. Myangoung 3. Prome	re. The chief town is H BURMAH. Provinces. Province. - Akyab. - Kyouk Phyco. - Sandoway. Province. - Bassein. - Myangoung. - Prome.		
Mercara. XIII. BRITIS In three I 1. Aracan 1. Akyab 2. Ramree 3. Sandoway 2. Pegu 1. Bassein 2. Myangoung 3. Prome 4. Rangoon -	re. The chief town is H BURMAH. Provinces. Province. - Akyab. - Kyouk Physoo. - Sandoway. Province. - Bassein. - Myangoung. - Prome. - RANGOON.*		
Mercara. XIII. BRITIS In three I 1. Aracan 1. Akyab 2. Ramree 3. Sandoway 2. Pegu 1. Bassein 2. Myangoung 3. Prome	re. The chief town is H BURMAH. Provinces. Province. Akyab. Kyouk Phyco. Sandoway. Province. Bassein. Myangoung. Prome. RANGOON.* Tounghoo.		

İ

\* The seat of the Chief Commissioner.

8



ſ

#### Presidency of Bengal-continued.

#### XIII. British Burmah-continued.

#### 3. Tenasserim Province.

- Districts. Chief Towns.
- 1. Amherst - Moulmein.
- 2. Shwaygeen -- Shwaygeen. 3. Mergui - Mergui.
- 4. Tavoy - Tavov.

# II.

#### MADRAS PRESIDENCY. In 20 Districts, and two Native Principalities.

III 20 Districts, and tw	to reactive remerbance
1. Bellary -	- Bellary.
2. Coimbatore -	- Coimbatore.
3. Cuddapah -	- Cuddapah.
4. Ganjam -	- Chicaeole.
5. Godavery -	- Rajamundry.
6. Kistnah -	- Masulipatam.
7. Kurnool -	- Kurnool.
8. Madras -	- MADRAS,*
9. Madura -	- Madura.
10. Malabar -	- Calicut.
11. Neilgherry Hills	- Neilgherry.
12. Nellore -	- Nellore.
13. North Arcot	- Chittore.
14. Salem -	
	- Salem.
15. South Arcot	- Cuddalore.
16. South Canara	- Mangalore.
17. Tanjore -	- Tanjore.
18. Tinnevelly -	- Pallamcottah.
19. Trichinopoly	- Trichinopoly.
20. Vizagapatam	- Vizagapatam.
* The seat of	the Governor.

#### THE NATIVE PRINCIPALITIES IN MADRAS PRESIDENCY.

- Trichoor.
- 1. Cochin 2. Travancore -- Trivandrum.

#### TT.

#### BOMBAY PRESIDENCY.

In three Divisions and Native Principalities.

#### 1. Northern Division.

- Collectorates. Sudder Towns. - Ahmedabad.
- 1. Ahmedabad -- Вомвач.\*
- 2. Bombay Island
- 3. Broach
  - Broach. - Dhoolia.
- 4. Candeish 5. Kaira
- 6. North Concan
- Tannah. 7. Surat -
  - Surat.

# \* The seat of the Governor.

Kaira.

#### 2. Southern Division.

- 1. Ahmednuggur - Ahmednuggur. - Belgaum.
- 2. Belgaum

Presidency of Bombay-continued.

Collectorates.	Sudder Towns.		
3. Dharwar -	- Dharwar.		
4. North Canara	- Honawar.		
5. Poona -	- Poona.		
6. Sattara -	- Sattara.		
7. Sholapore -	- Sholapore.		

8. South Concan - Rutnagherry.

#### 3. Sinde Division.

1.	Hydrabad	•	- Hydrabad.
	Kurrachee		- Kurrachee.

3. Shikarpoor -- Shikarpoor.

#### THE NATIVE PRINCIPALITIES IN THR BOMBAY PRESIDENCY.

- 1. Akraunee.
- 2. Bandsda.
- 3. Cambay.
- 4. Cutch.
- 5. Daung.
- 6. Dhurrumpoor.
- 7. Guzerat (the Guicowar's Government) :--

#### Divisions of Guzerat :-

#### On the Mainland,

- 1. Baroda.
- 2. Puttun.
- 3. Wusravee.

#### In Kattywar.

- 4. Babriawad.
- 5. Burda.
- 6. Gohilwar.
- 7. Hallar.
- 8. Jhallawur.
- 9. Muchkanta.
- 10. North Kattywar.
- 11. Okamandal.
- 12. Oond Surweys.
- 13. South Kattywar.
- 14. Soruth.
- 8. Hubshee (Abyssinian) Territory.
- 9. Jowaur. 10. Kolapore.

- 11. Khyrpore (Sinde).
   12. Myhee Caunta.
   13. Mewassee Country (Rewa Caunta Agency).
- 14. Pahlunpore.
- 15. Peint with Hursool. 16. Rewa Caunta Agency.

  - 1. Barreah.
    - 2. Deogurh.
    - 3. Lunawara.
    - 4. Oodepore or Mohun.
    - 5. Rajpeepla.
    - 6. Soauth.

Note.—In Rewa Caunta Agency 1 and 2 are tributary to the Bombay Government; 3 is tributary to the Guicowar and Scindia; 4 and 5 to the Guicowar; 6 to Scindia.

Digitized by Google

9

2. Southern Division -continued.

# Presidency of Bombay-continued.

Native Principalities-continued.

# 17. Sattara Jaghires. 1. Akulkote. 2. Bhore.

- 3. Juth.
- 4. Ounde.
   5. Phultun.
- 6. Wyhee. 18. Sawunt-Warree.
- 19. Southern Mahratta Jaghires.
  - 1. Hablee.
  - 2. Jhumkunda. 3. Koonwar.

  - 4. Meeruj.
  - 5. Moodhole.
  - 6. Nurgoond.
  - 7. Sanglee.
  - 8. Savanore.
  - 9. Shedbal.

#### 5.

THE FRENCH TERRITORIES.

#### In Bengal.

1. Chandernagore.

#### In Madras.

- 2. Karical, on the delta of the Cauvery.
- 3. Mahé, in Malabar.
- 4. Pondicherry, in South Arcot, the seat of government.
- 5. Yanaon, on the delta of the Godavery.

#### 6.

# THE PORTUGUESE TERRI-TORIES.

- In Bombay.
- 1. Daman, in North Concan. 2. Diu, in Kattywar.
- 3. Gos, adjoining North Canara, the seat of government.

#### MAPS OF WESTERN ASIA, &c.

- 1. Turkestan.
- 2. Turkish Empire.
- 1. Assyrian vestiges.
  - 2. Mesopotamian surveys.
- 3. Persian Gulf.
- 4. Arabia.

Aden.

#### CENTRAL ASIA.


#### STRAITS SETTLEMENTS.

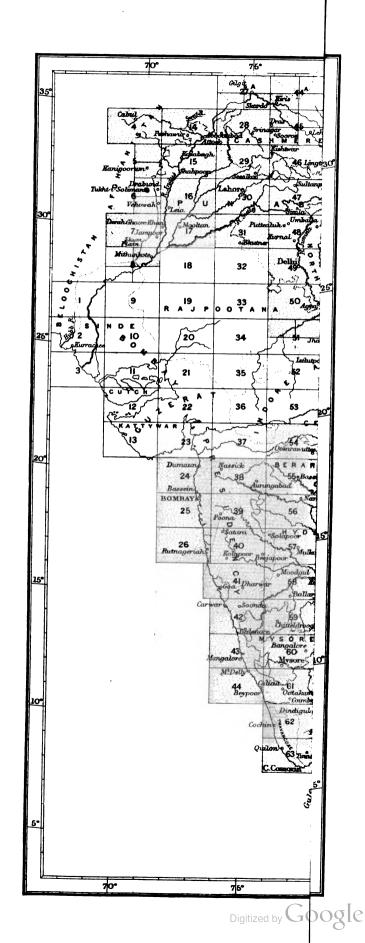
8.

# GEOLOGICAL SURVEY OF INDIA.

#### ALPHABETICAL LIST OF NAMES.







# A CATALOGUE OF MAPS

#### OF THE

# BRITISH POSSESSIONS IN INDIA

AND

# OTHER PARTS OF ASIA.

#### PUBLISHED BY ORDER OF HER MAJESTY'S SECRETARY OF STATE FOR INDIA IN COUNCIL.

# THE INDIAN ATLAS.

### CONSTRUCTED ON THE BASIS OF THE TRIGONO-METRICAL SURVEY OF INDIA, FROM THE TOPOGRAPHICAL AND REVENUE SURVEYS; and engraved on copper, by John Walker, Esq., F.R.G.S., Geographer to the Indian Government. Scale 4 miles to 1 inch.

The Atlas is designed to extend to 177 sheets, with an Index Map, etc.; size of each sheet 40 inches by 27; price 4s. Some of the sheets are published in quarters, price 1s. 6d. each; the following are published :---

1.

INDEX to the INDIAN ATLAS. A Map of India, showing the limits of each sheet of the Atlas, and distinguishing those which are published. Scale, 104 miles to 1 inch; size, 24 inches by 33; price 2s.
 A small edition of the Index Map is issued gratis.

#### 2.

# PUBLISHED SHEETS of the INDIAN ATLAS in numerical order, with the names of the principal places in each.

- 4. Koorum Valley, Cabul.
- 5. N.E. Quarter sheet. Hussun Kheil. S.E. Quarter sheet. Mahsood - Wuzeeri hills, Tank.
- 6. N.E. Quarter sheet. Tukht-i-Soliman peak, Drabund.
  - S.E. Quarter sheet. Vehowah.
- 7. Vuddore, Jampoor, Shum plain.
- 8. N.E. Quarter sheet. Mittun-Kote.
- Bunnoo, Kalabagh, Pind-Dadun-Khan.
   Dehra-Ishmael-Khan, Leia, Jhung.
   Dehra-Ghazee-Khan, Mooltan.
   Damaun, Jowar, Bhewndee.

14. Jelalabad, Peshawur, Attock, Swat.

- 25. Bombay, Bhore ghaut, Ban-Kote.
- 26. Rutnagherry, Unjunvel, Viziadroog.
- 97 Joined to shoot 41
- 27. Joined to sheet 41.
- 27A. S.E. Quarter sheet. Skardo, Astor.

- 28. Cashmere, Abottabad, Deosai plain.
- 29. Rawul-Pindi, Jamoo, Sealkote.
- 30. Lahore, Umritsur, Jalindhur.
- 31. Pak-Pattun, Sirsuh, Bhutteeanna.
- 38. Nassick, Thul ghat, Arungabad.
- 39. Poona, Mahabuleshwur.
- 40. Satara, Kolapoor, Beejapoor.
- 41. Goa, Darwar, Belgaum.
- 42. North Canara, Soonda, N.W. Mysore. 43. South Canara, Coorg, S.W. Mysore.
- 44. Beypoor, Calicut, Cannanore.
- 44A.S.W. Quarter sheet. Balti, Masherbrum peak.
- 45. N.W. Quarter sheet. Dras, Indus and Shyok rivers. S.W. Quarter sheet. Sooroo and
- Zaskar rivers.
- 46. Chamba, Kulu, Lahaol, Spiti.
- 47. Loodheeanuh, Simla, Kangra, Chini.
- 48. Bijnour, Dehra, Sirhind, Puttiala.
- 49. Delhi, Meerut, Jhujhur, Hissar.
- 50. Agra, Bhurtpoor, Dholpoor, Ulwar.
- 51. N.E. Quarter sheet. Gwalior. N.W. Quarter sheet. Tonk.
- 54. Gawilgurh, Nurnulla, Oomrawutty, Boorhanpoor. Incomplete. 55. Maiker, Bassim, Jaulnah, Berar.
- 56. Patree, Daroor, Kowlass, Beder. 57. Sholapoor, Koolburga, Koilconda.
- 58. Raichoor, Moodgul, Bellary, Kurnool.
- 59. North-East Mysore, Ceded Districts.
- 60. Mysore, Seringapatam, Bangalore. 61. Coimbatoor, Neilgherries, Wynaad.
- 62. Cochin, Dindigul.
- 63. Cape Comorin, Tinnevilly, Quilon.
- 65. Gangotri, Shipki. Incomplete. 66. Almorah, Nynee Tal, Gurhwal. Incomplete.
- 67. Bareilly, Moradabad, Budaon.
- 68. Furruckabad, Cawnpoor, Etawah.
- 69. N.E. Quarter sheet. Calpee, Humeerpoor. N.W. Quarter sheet.
  - Jaloun.
  - S.W. Quarter sheet. Jhansee.
- 70. N.W. Quarter sheet. Lulutpoor.
  - Dumoh.
    - S. E. Quarter sheet. S.W. Quarter sheet. Saugor.

- 71. N.W. Quarter sheet. Nursinghpoor.
- 72. Nagpoor, Seonee, Chindwarra.
- 73. Chandah, Hingunghaut, East Berar.
- 74. Eilgundel, Warungul, Medduck, Nirmul. Imperfect.
- 75. Hydrabad, Bhonageer, Daverconda.
- 76. Guntoor, Kurnool.
- 77. Cuddapah, Nellore, Tripetty hills.
- 78. Madras, Arcot, Kistnagherry, Chittoor. 79. Pondicherry, Tanjore, Salem.
- 80. Madura, Point Calymere, Ramnad.
- 81. Tuticorin, Gulf of Manar.
- 87. Lucknow, Fyzabad, Oudh, Buraech.
- 88. Allahabad, Mirzapoor, Benares.
- 89. Rewah.
- 90. S.E. Quarter sheet. Ratanpur. 91. N.E. Quarter sheet. Belaspur.
- S.E. Quarter sheet. Kaoria, Chura. 92. N.E. Quarter sheet. Noagarh, Karial.
- 94. Rajamundry, Coringa, Ellore.
- 95. Masulipatam, Guntoor, mouths of the Kistna.
- 102. Khatmandoo, Bettiah, Goruckpoor.
- 103. Patna, Azimgurh, Tirhoot, Behar.
- 104. Palamow, Hazareebagh, South Behar.
- 105. N.E. Quarter sheet. Palkot, Jeria. S.E. Quarter sheet. Gangpoor, Saranda. Imperfect.
- Sonpoor, 106. Sumbulpoor, Sarangur, Talcheer.
- 107. Ganjam, Kalahandy, Chinna-Kimidi.
- 108. Calingapatam, Vizianagram.
- 109. Vizagapatam.
- 111. Northern Tirhoot and Purneah, part of Sikkim.
- 112. Purneah, Monghyr, Bhagulpoor.
- 113. Beerbhoom, Raneegunj, Parasnath.
- 114. Midnapoor, Bancoorah, Chaibassa.
- 115. Balasore, Cuttack, Koenjur.
- 116. Pooree, Chilka Lake.
- 118. Kooch-Behar, Darjeeling.
- 119. Bograh, Rungpoor, Dinajpoor, Malda.
- 120. Moorshedabad, Pubna, Burdwan, Jessore, Nuddeah.
- 121. Twenty-four Pergunnahs, Calcutta, Mutlah, part of Soonderbuns.



## The Triangulation of India. General Maps.

- INDEX to the GREAT TRIGONOMETRICAL SURVEY of INDIA, exhibiting in one view the Districts of Bengal, Madras, and Bombay Presidencies, the several series of triangulation, and the sections of the Indian Atlas to the year 1860. Scale, 96 miles to 1 inch; size, 24 inches by 26; price 2s.
- INDEX to the GREAT TRIGONOMETRICAL SURVEY of INDIA, showing the principal triangulation, the topography in connection with the G. T. Survey, Col. Lambton's principal triangles in the Madras Presidency, the lines of the spirit-leveling operations, and the secondary triangulation to fix the peaks of the Himalaya and Soolimani ranges. To 1st May 1866. J. T. Walker, Lieut.-Col. Royal Engineers, Superintendent G. T. Survey. Scale, 96 miles to 1 inch; size, 24 inches by 26; price 2s.
- Plan of the TRIGONOMETRICAL OPERATIONS carried on in the Peninsula of India, from the year 1802 to 1814 inclusive, under the superintendence of Lieut.-Col. Wm. Lambton. London, 1827. Scale, 8 miles to 1 inch; on 8 sheets; size of each, 23 inches by 34; price 16s.
- Plan of the TRIGONOMETRICAL OPERATIONS in the Nizam's dominions, extending from Kurnool to the Godavery by Lieut.-Col. Wm. Lambton. Scale, 8 miles to 1 inch; size, 36 inches by 22; price 2s.
- Sketch of the PRINCIPAL TRIANGLES extending over that part of the Nizam's dominions laying to the eastward of Nirmul and Kurnool. By Lieut.-Col. Wm. Everest and Capt. George Everest. Scale, 8 miles to 1 inch; size, 32 inches by 24; price 2s.
- Plan of the SECTION of the GREAT ARC SERIES of INDIA comprised between the bases of Seronj and Dehra Dun, and thence continued approximatively to the station of Jharsu on the north, and Simla on the west. By Lieut.-Col. Everest, Surveyor-General of India, and his Assistants. Scale, 10 miles to 1 inch; size, 68 inches by 13; price 4s.
- Plan of the SECTION of the GREAT ARC SERIES of INDIA comprised between the bases of Seronj and Beder, and thence continued southerly to the stations of Goraegat and Topkonda. By Lieut.-Col. Everest, Surveyor-General of India, and his Assistants. Scale, 10 miles to 1 inch; size, 64 inches by 13; price 4s.
- Chart of the FIRST SECTION of the NORTH-WEST SERIES under the superintendence of Lieut.-Colonel A. S. Waugh, Engineers, Surveyor-General of India. 1847 to 1854. Scale, 4 miles to 1 inch; size, 60 inches by 70; price 12s.

# GENERAL MAPS OF INDIA.

Hand Map of INDIA. 1869. Scale, about 2° to 1 inch; size, 2 feet square. Coloured and folded in a cover, price 2s. The sheet uncoloured, price 1s.

Sketch Map of INDIA, showing the Political and Revenue Divisions. 1868. Scale, 32 miles to 1 inch; size, 66 inches by 68; price 12s.

- Index to the DISTRICTS and DIVISIONS of INDIA, 5th Edition. 1868. Scale, 96 miles to 1 inch; size, 26 inches by 28; price, in cover, 2s.
- DISTRICTS and DIVISIONS of INDIA. 1862. Scale, 96 miles to 1 inch; size, 26 inches by 28; price 2s.
- Sketch Map of INDIA, showing the lines of Railway and Electric Telegraph. By John Walker. Scale, 80 miles to 1 inch; size, 29 inches by 29; price 2s.
- INDIA (No. 1). 1869. Published under the direction of Colonel H. L. Thuillier, F.R.S., Surveyor-General of India. Scale, 256 miles to 1 inch; size, 12 inches by 13; price 1s.
- INDIA (No. 2A.) 1869. Published under the direction of Colonel H. L. Thuillier, R.A., F.R.S., Surveyor-General of India. Scale, 128 miles to 1 inch; size, 22 inches by 24; price 2s. each.
- The COAST of INDIA from KARACHI to SINGAPOOR. Showing positions of Wrecks during the year 1866. (Compiled in the Office of the Surveyor-General of India, Calcutta, July 1867.) Scale, 1 degree to 1 inch; size, 80 inches by 44; price 3s.
- NORTHERN INDIA. In seven sheets. Scale, 16 miles to 1 inch; size of each, 24 inches by 19; price of each, 4s.
  - The following are published :----
    - No. 3. Delhi and Meerut to Simla, Kangra, and Lahore.
    - No. 4. Kumaon, Gurhwal, Allyghur, Buraech.
    - No. 7. North-West Provinces, eastern part; Tirhoot and Chota Nagpore.
- Skeleton Map of INDIA, to illustrate the Lines of Telegraph in 1868. Prepared from information furnished by the Officiating Director-General of Telegraphs in India. Scale, 96 miles to 1 inch; size, 2 feet square. Folded in a cover, price 1s.
- Sketch Map of INDIA. By John Walker. (Containing Roads, and Canals for navigation and irrigation, from official information to 1864; also Railways and Telegraph lines and stations to the present time.) Scale, 32 miles to 1 inck; on 6 sheets; size, 66 inches by 54; price 12s.
- A Sketch of the MOUNTAINS of INDIA and its Borders. With a comparative series of Vertical Sections. By Trelawny Saunders. 1870. Scale, 3 degrees to 1 inch; size, 16 inches by 13; price 1s.
- A Sketch of the RIVER BASINS of INDIA and its Borders: an adaptation of the previous map. By the same author. *Price* 1s.



# BENGAL PRESIDENCY.

Including thirteen Governments, Agencies, &c., under the Viceroy, vis.: 1, the Lower Provinces; 2, the North West Provinces; 3, Oude; 4, the Punjab; 5, Cashmere; 6, Rajpootana; 7, the Indore Agency; 8, the Central Provinces; 9, Berar; 10, the Agency of Jeypoor, &c.; 11, Hyderabad; 12, Mysore and Coorg; 13, British Burma.

# I. THE LOWER PROVINCES.

Including eight Regulation Provinces, viz. :-Bhagulpore, Burdwan, Chittagong, Cuttack, Dacca, Presidency, Patna, and Rajshaye; and three Non-regulation Provinces, viz. :-Assam, Chota-Nagpore, and Cooch-Behar; also the Native Principalities of Cuttack, Sikkim and Muneepore.

#### General Maps.

- BENGAL, BEHAR, and ORISSA, comprising the Lieut.-Governorship of Bengal.\* 1868. Scale, 32 miles to 1 inch ; size, 27 inches by 40; price 4s.
- POSTAL Map of BENGAL and BEHAR, † showing the General and District Post Offices and Lines. 1862. Scale, 32 miles to 1 inch; size, 27 inches by 36; price 4s.
- NORTH-EAST FRONTIER, BENGAL. Including SIKKIM, BHOOTAN, ASSAM, GARROW, GOSSYAH, JYNTEEA, and NAGA HILLS, DINAJPOOR, DARJEELING, RUNGPOOR, SYLHET, CACHAR, COOCH-BEHAR, &c. 1865. Scale, 8 miles to 1 inch: on 6 sheets; size of each, 22 inches by 30; price 12s.
- The EASTERN BRITISH FRONTIER, bordering on BURMAH and MUNEFPOOR, from the latest surveys. 1869. Scale, 8 miles to 1 inch; size, 36 inches by 24; price 2s., folded in a cover.
- Plan of the COUNTRY bordering the GREAT TRUNK ROAD<sup>†</sup> between CALCUTTA and BENARES. Based on the Great Triangulation and Revenue Survey operations to 1857, with a Polymetrical Table of Distances in the Bengal Presidency, and the names of the Staging Bungalows from Calcutta to Benares with the distances between them. Scale, 8 miles to 1 inch; size, 32 inches by 48; price 8s.
- COUNTRY NORTH of GANGES from MONGHYR to ALLAH-ABAD. Compiled from the Revenue Surveys, based on the Great Trigonometrical operations to 1858. Scale, 8 miles to 1 inch; size, 32 inches by 40; price 6s.

# I. BHAGULPORE PROVINCE.

Including the Districts of - 1, Bhagulpore ; 2, Monghyr ; 3, Purneah ; 4, part of the Sonthal Purgunnahs.

1. Bhagulpore District.

Map of the DISTRICT of BHAUGULPOOR, surveyed by Capt. W. S. Sherwill and Mr. J. J. Pemberton, Revenue Surveyors, in 1846, '47, '48, '49, and '50. Scale, 4 miles to 1 inch ; size, 48 inches by 35; price 4s.

<sup>\*</sup> Properly, the Lower Provinces.

<sup>†</sup> The East Indian Railway, with its stations, is also traced.

#### BENGAL PRESIDENCY.--- I. THE LOWER PROVINCES.

BHAUGULPOOR, Plan of the TOWN, surveyed in 1867-8 by Lieut. Stewart, Revenue Surveyor, and Native Assistants. Scale, 6 inches to 1 mile; size, 21 inches by 40; price 4s.

## 2. Monghyr District.

- MONGHYR (DISTRICT). 1836 to '39 and 1845 to '47. Scale, 1 mile to 1 inch; on 17 sheets, with Index-map and title on sheet 15; size, 11 feet by 8; price 17s.
- Map of the DISTRICT of MONGHYR, surveyed by Capt. W. S. Sherwill, 66th Regt. N.I., Revenue Surveyor, in 1845, '46, and '47. Scale, 4 miles to 1 inch; size, 45 inches by 29; price 4s.
- CIVIL STATION and FORT of MONGHYR. 1866-7. Scale, 6 inches to 1 mile; size, 18 inches by 24; price 1s.

#### 3. Purneah District.

Map of the DISTRICT of PURNEAH, surveyed by Messrs. J. Fitzpatrick and J. J. Pemberton, Revenue Surveyors, in 1840, '41, '42, '43, '44, '45, '46, and '47. Scale, 4 miles to 1 inch; size, 35 inches by 37; price 4s.

# II. BURDWAN PROVINCE.

Including the Districts of - 1, Bancoorah; 2, Beerbhoom; 3, Burdwan; 4, Hooghly; and 5, Midnapore.

#### 1. Bancoorah District.

DISTRICT BANCOORAH, or West Burdwan. 1854 to 56. Scale, 4 miles to 1 inch; size, 22 inches by 27; price 2s.

PERGUNNAH or MAIN CIRCUIT Maps of DISTRICT BANCOORAH, or West Burdwan. 1854 to 56. Scale, 1 mile to 1 inch; Nos. 1 to 7; on 7 sheets, including a General Map of the District; price 14s.

No. 1. Purgunnahs Bishenpoor, Baruhazaree, Sahurjorah, &c.

No. 2.	"			Malliarah, &c.
No. 8.	,,	>>	"	
No. 4.	<b>&gt;</b>	>>	"	
Nos. 5, 6.	<b>57</b>	*	**	and Johanabad.
No. 7.	,,	"	**	Shahazadpoor, &c.

#### 2. Beerbhoom District.

Map of the DISTRICT of BEERBHOOM, surveyed by Capt. W. S. Sherwill, Revenue Surveyor, 1849 to 52. Scale, 4 miles to 1 inch; size, 27 inches by 40; price 2s.

PERGUNNAH or MAIN CIRCUIT Maps of DISTRICT BEERBHOOM. Scale, 1 mile to 1 inch; Nos. 1 to 13; on 14 sheets, including a General Map of the District; price 30s.

No. 1. Tuppeh Saruth Deoghur, 2 sheets.

No. 2. Map of Taluka Pubbia. (Sonthal Pergunnah.)



#### BENGAL PRESIDENCY .--- I. THE LOWER PROVINCES.

No. 3. Map of purgunnahs Nonee and Mullerpoor.

No. 4. Tuppeh Kundit Kurayah. (Sonthal pergunnah.) No. 5. Map of purgunnahs Zynoojal and Alinuggur. No. 6. Map of tuppehs Hurripoor and Mohumdabad, with pergunnahs Hookmapoor-Khutunga, Akbershahee, and Dhawa.

No. 7. Pergunnahs Shahallumpoor and Khirnee, with talooka Pudra.

- No. 8. Map of purgunnahs Synbhoom, Bhoorkundeh, Umdhureh, Khurgaon, Barbuksing, and Sheopoor.
- No. 9. Map of purgunnahs Dureen Molisser, and Sabik Molisser.

No. 10. Purgannahs Inchapokur, Futtehpoor, Poorundurpoor, and Kootoobpoor. No. 11. Purgunnahs Suroobsing, Shahzadpoor, and Jowas Ibrahimpoor. No. 12. The same as No. 8, geologically coloured.

No. 13. The same as No. 5, geologically coloured.

Index Map.

#### 3. Burdwan District.

DISTRICT BURDWAN, 1855 to '57. Scale, 4 miles to 1 inch; size, 24 inches by 34; price 2s.

PERGUNNAH or MAIN CIRUCIT Maps of DISTRICT BURDWAN. 1855 to 1857. Scale 1 mile to 1 inch; Nos. 1 to 10; on 11 sheets, including a General Map of the District on the scale of 4 miles to 1 inch; price 35s.

No. 1.	Purgunnah	Monohurshahee.
No. 2.	"	Dheyia, Indranee, &c.
No. 3.	,,	Jhehangeerabad, Sautsoika, &c.
No. 4.	22	Raneehattee, Umbeeka Raiepoor, &c.
No. 5.	,,	Nuluhee, Choteepoor, and Havellee.
No. 6.	22	Shahabad, Auzmutshahee, and Burdwan.
No. 7.	"	Burdwan, Auzmutshahee, Bagha, &c.
No. 8.	,,	Chumpanugguree, Senpaharee, &c.
No. 9.	99	Sherghur.
No. 10	• >9	Khundghose, Sumurshahee, Havellee.

## 4. Hooghly District.

Map of the DISTRICT of HOOGLY. Surveyed by Mr. W. A. Wilson, Assistant Revenue Surveyor, in 1844, '45, and '46. Scale, 4 miles to 1 inch; size, 26 inches by 24; price 2s.

The TOWN ENVIRONS of SERAMPOOR, District and Hooghly. Scale, 16 inches to 1 mile; size, 27 inches by 43; price 5s. Mounted to fold in a cloth cover.

#### 5. Midnapore District.

Map of the DISTRICTS of MIDNAPOOR and HIJELLEE, surveyed by Lieuts. R. Mathison and J. F. Egerton, Revenue Surveyors; and Mr. W. A. Wilson, Assistant Revenue Surveyor; in 1838, '39, '40, '41, '42, '43, '44, and '45. Scale, 4 miles to 1 inch; size, 31 inches by 39; price 4s.

# III. CHITTAGONG PROVINCE.

Including the Districts of-1, Bulloah; 2, Chittagong; 3, Tipperah.

2. Chittagong District.

#### Map of the DISTRICT of CHITTAGONG. Surveyed by Lieut. H. Siddons, Bengal Engineers, Revenue Surveyor, in 1835, '36, '37, '38, '39, '40, and '41. Scale, 4 miles to 1 inch; on 2 sheets; size, 43 inches by 23; price 2s.

(5968.)

BENGAL PRESIDENCY .--- L THE LOWER PROVINCES.

- DISTRICT of CHITTAGONG. 1835 to '41, and 1861 to '66. Scale, 4 miles to 1 inch: on 3 sheets; size of each, 22 inches by 30; price without hills 6s., or with hills 8s.
- Plan of the STATION of CHITTAGONG. By E. R. Boileau, Assistant Revenue Surveyor. Scale, 12 inches to 1 mile; size, 43 inches by 26; price 2s.

3. Tipperah District.

DISTRICTS TIPPERAH and NOACOLLY, including HILL TIPPERAH. 1861 to '65. Scale, 4 miles to 1 inch; on 4 sheets; size, 48 inches by 38; price 8s.

PERGUNNAH Maps of DISTRICT TIPPERAH. Scale, 1 mile to 1 inch; Nos. 1 to 12 on 11 sheets; price 44s. There is no Index or General Map for this District.

No. 1. Pergunnah Seraeel. 1861-2.

No. 2.	。 "	Noornuggur, &c.
No. 3.	"	Burdakhat, Nowabad, &c.
No. 5.	>>	" Pateekera, &c.
Nos. 4 & 6	• >>	", Nowabad, Meharkool, Gungamandal, &c.
No. 7.	,,	Dollace, Mahabutpoor, &c.
No. 8.	37	Homnabad, Kadba, &c.
No. 9.	<b>))</b>	Mehurkool, Bagasaeer, &c.
No. 10.	"	Khundul, &c.
No. 11,	"	Mahabutpoor, Tora, &c.
No. 12.	**	Mehar, Chowdogaon, &c.

CIVIL STATION of COMILLAH. 1862, '63. Scale, 8 inches to 1 mile; size, 27 inches by 40; price 2s.

# IV. CUTTACK (ORISSA) PROVINCE.

Including the Districts of-1, Balasore; 2, Cuttack; 3 Pooree.

#### General Map.

Map of the PROVINCE of ORISSA, comprising the Northern, Central, and Southern Divisions of Cuttack; or Balasore, Cuttack, and Pooree. Surveyed by Lieuts. H. L. Thuillier, R. Smith, and Mr. J. Fitzpatrick, Revenue Surveyors, 1837 to 1842. Scale, 4 miles to 1 inch; on 4 sheets; size, 61 inches by 54; price 12s.

#### 1. Balasore District.

- Map of the DISTRICT of BALASORE. Surveyed by Mr. John Fitpatrick, Revenue Surveyor, in 1838, '39, '40, '41, and '42. Scale, 4 miles to 1 inch; size, 33 inches by 27; price 3s.
- Map of BALASORE or NORTHERN DIVISION of CUT-TACK, exhibiting the Pergunnahs and other local divisions. Surveyed in seasons 1838, '39, '40, '41, and '42. Scale, 1 mile to 1 inch: on 8 sheets; size of each, 27 inches by 22; price 16s.



#### 2. Cuttack District.

- CENTRAL DIVISION of CUTTACK, showing the boundaries of Purgunnahs and other local divisions. Surveyed in 1838, '39, '40, '41, and '42, A.D. By Lieut. R. Smyth, Revenue Surveyor. Scale, 1 mile to 1 inch : on 15 sheets, with a separate Index Map; size of each sheet, 80 inches by 22; price 30s.
- Map of the DISTRICT of CUTTACK. Surveyed by Lieut. R. Smyth, Bengal Artillery, Revenue Surveyor, in 1838, '39, '40, <sup>5</sup>41, and '42. Scale, 4 miles to 1 inch; size, 26 inches by 33; price 3s.
- KILLAH BANKEE, District Cuttack. Surveyed by Lieut. Henry Thuillier, Bengal Artillery. Seasons 1837, '38, '39, '40, '41. Scale, 1 mile to 1 inch ; size, 22 inches by 30; price 1s.
- Map of the TOWN and STATION of CUTTACK. Surveyed by Lieut. R. Smyth, Bengal Artillery, Revenue Surveyor, in season 1840-1. Scale, 4 inches to 1 mile; size, 26 inches by 33; price 3s.

# 3. Pooree District.

- Map of POOREE or SOUTHERN DIVISION of CUTTACK, exhibiting the Pergunnahs, Killahs, Zillahs, and other local divisions; with the Chilka Lake. Surveyed in seasons 1837, '38, '39, '40, 41, by Lieut. Henry Thuillier, Bengal Artillery. Scale, 1 mile to 1 inch: on 9 sheets; size, 75 inches by 106; with a separate Index; price 18s.
- Map of the DISTRICT of POOREE or SOUTHERN DIVISION of CUTTACK. Surveyed by Lieut. H. L. Thuillier, Bengal Artillery, in 1837, '38, '39, '40, and '41. Scale, 4 miles to 1 inch ; size, 26 inches by 33 ; price 3s.
- Plan of the CITY of JUGGURNAUTH, or SREE PROSOO-TOMKHATER, District Pooree. Surveyed by Lieut. H. L. Thuillier, Artillery, Revenue Surveyor, season 1840-41. Scale, 8 inches to 1 mile; size, 26 inches by 36 ; price 3s.

# V. DACCA PROVINCE.

Including the Districts of-1, Backergunje; 2, Cachar; 3, Dacca; 4, Fureedpoor; 5, Mymensing; 6, Sylhet.

#### 1. Backergunje District.

- DISTRICT of BACKURGUNJ. 1860-3. Lower Provinces Revenue Survey. Surveyed by Major J. E. Gastrell, and Lieut. W. J. Stewart, Revenue Surveyors, and Assistants. Scale, 4 miles to 1 inch ; size, 40 inches by 30 ; price 6s.
- PERGUNNAH or MAIN CIRCUIT Maps of DISTRICT BACKERGUNJE. 1860-63. Scale, 1 mile to 1 inch; Nos. 1 to 21, on 13 sheets, including a General Map of the District on the scale of 4 miles to 1 inch, price 80s. No. 1. Purgunnahs Kotaleepara, Futtehjungpoor, &c.

No. 2. Purgunnahs Bungrora, Beermohun, &c.

A

Nos. 3 and 4. Purgunnahs Edilpoor, &c.

Nos. 5 and 9. Purgunnahs Selimabad, Chundrodeep, &c.

в 2

No. 6. Purgunnahs Selimabad, Chundrodeep, &c.

Nos. 7 and 8. Purgunnahs Edilpoor, Chundrodeep, &c.

No. 10. Purgunnahs Syudpoor, Selimabad, &c., and portion of Sunderbuns adjoining.

б

ກາ

łu

26

Nos. 11 and 14. Purgunnahs Boozoorg, Oomedpoor, Arungpoor, &c.

No. 12. Purgunnahs Chundrodeep, Shaistanuggur, &c.

Nos. 13, 15, and 17. Purgunnahs Chundrodeep, Nazirpoor, &c.

Nos. 16, 20, 22, 23, 24. Purgunnahs Syudpoor and Boorzoorg Oomedpoor, together with adjacent portions of Soonderbuns.

Nos. 18, 19, and 21. Purgunnahs Chundrodeep and Jafrabad, Rufeanuggur, and portion of Soonderbuns adjoining.

#### 2. Cachar District.

#### CIVIL STATION and CANTONMENT of SILCHAR, District Cachar, surveyed on January 1867. Scale, 12 inches to 1 mile; on 2 sheets; size complete, 40 inches by 32; price 4s.

#### 3, 4. Dacca and Fureedpoor Districts.

DISTRICTS of DACCA and FUREEDPOOR. 1857 to '60. (Surveyed by Capt. J. E. Gastrell and Mr. N. T. Davey.) Scale, 4 miles to 1 inch; size, 38 inches by 42; price 4s.

# 3. Dacca District.

#### PERGUNNAH or MAIN CIRCUIT Maps of DISTRICT DACCA. 1857 to 1860. Scale, 1 mile to 1 inch; Nos. 1 to 14 on 9 sheets; price 36s. There is no Index Map with the series, but there is a separate District Map of Dacca and Fureedpoor.

Nos. 1 and 2. Purgunnah Bhowal, &c.

" 8 and 4. Purgunnahs Echapoor, Bhowal, Jehangeernuggur, &c.

- ,, 5 and 6. Purgunnah Chandpertap, &c.
- , 7 and 8. Purgunnahs Mokeemabad, Arungabad, &c.

	<b>^</b>	•		•	•	•
"	9.	"	- 17		"	
,,	10.	33	krump00	r.		
	11.		Sunorgaon,	Mohe	shurde	ю, &с.
<b>n</b>	12.		Moheshurd	ee and	Bhow	al.
	13 and 14 #		Rainuour a	nd By	kunthr	000

CITY of DACCA including CANTONMENTS. 1859. Scale, 12 inches to 1 mile; size, 86 inche by 48; price 10s. 6d., mounted to fold in a cloth cover.

#### 4. F edpoor District.

Nos.	1 and 3.	Purgunnahs	Nuseebshahee, Moheemshahee, &c.
"	2 and 8.	。 "	Huvelee, Shatoir, Chur Mukoondea, &c.
"	4, 5, and	6. "·	Nuldee, Telechatee, Jullalpoor, Huvelee, &c.
	7 and $7\frac{1}{2}$		Mokimpoor, Scoltanpoor, Khurroreea, &c.
,,,	9.	"	Jullalpoor.

CIVIL STATION of FUREEDPOOR. 1858-59. Scale, 8 inches to 1 mile: size, 21 inches by 18; price 4s. mounted to fold in a cloth cover.

\* Nos. 13 and 14 have been transferred to District Backergunje.

# 5. Mymensing District.

- DISTRICT MYMENSING. 1850 to 1857. Sheet of the Revenue Survey of India under the direction of Lieut.-Col. H. L. Thuillier, F.R.G.S., Surveyor-General of India. Surveyed by Messrs. A. Wyatt, Revenue Surveyor; F. S. Swiney, Assistant Revenue Surveyor, and sub-assistants. Scale, 4 miles to 1 inch ; size, 46 inches by 38; price 6s.
- PERGUNNAH or MAIN CIRCUIT Maps of DISTRICT MYMENSING. 1850 to '57. Scale, 1 mile to 1 inch; Nos. 1 to 49; on 25 sheets, including a General Map of the District on the scale of 4 miles to 1 inch; price 5l. 6s.
  - No. 1. Purgunnah Attia.
  - " 2. Portions of Purgunnahs Kagmaree and Burbazoo.
  - " 3. Purgunnah Pokhureea, &c. ,,
  - " 6. Purgunnah Burbazoo.
  - " 8 and 9. Purgunnah Alapsing.
  - " 15 and 16. Purgunnahs Jafurshahee and Mookeemabad.
  - 17 and portion of 13. Purgunnah Kagmaree. ,,
  - 20. Purgunnah Run Bhowal. "
  - "
  - 23. Mymensing, and Tuppeh Sutsikka of Purgunnah Alapsing, &c. 25. Portions of Purgunnahs Hooseynshahee, and Tuppeh Toollunder of 37 Kooreekhaee, &c.
  - 26. Portions of Purgunnahs Joar-Hooseynpoor and Tuppeh Hazradee, &c. "
  - 99
  - 24 and 28. Purgunnahs Mymensing, Raedom, Nusseeroojeeal, &c. 29 and 20. Portions of Purgunnahs Mymensing and Durzeebazoo, &c. 22
  - 27 and 31. Portions of Purgunnahs Hooseynshahee, Nusseeroojeeal, Tuppeh " Singdha, Durzeebazoo, Hazradee, &c. 32 and 33. Portion of Purgunnah Nusseeroojeeal.
  - ,,
  - 34, 35, 36. Portions of Tuppehs Hazradee and Kooree Khaee. ...
  - 37. Portions of Purgunnahs Joanshahee, &c. ,,
  - 38 and 39. Purgunnah Khulleeajooree and portions of Purgunnahs Joan-99 shahee, and Nusseeroojeeal.
  - " 40. Portions of Purgunnahs Shooshung, Mymensing, &c.

  - 41 and 42. Portion of Purgunnah Shooshung, Mynching, ecc.
    43 and 44. Portion of Purgunnah Sheyrpoor, &c.
    45 and 46. Portions of Purgunnahs Sheyrpoor, Pokhureea, &c.
    47. Purgunnah Sheyrpoor, and Tuppeh Sathsikka of Alapsing.
  - 48 and 49. Purgunnahs Shooshung, Sheyrpoor, &c.
- CIVIL STATION and TOWN of MYMENSING. 1853-54. Scale, 8 inches to 1 mile; size, 27 inches by 36; price 2s.

## 6. District Sylhet.

- Lower Provinces Revenue Survey, DISTRICT SYLHET. Scale. 1 inch to 1 mile : on 11 sheets, with an Index Map separate ; size of each sheet, 40 inches by 30 ; price 33s.
- DISTRICT SYLHET. 1860 to '65. Scale, 4 miles to 1 inch; size, 26 inches by 34; price 4s.

# VI. PRESIDENCY PROVINCE.

Including the Districts of-1, Jessore; 2, Nuddea; 3, Sunderbunds; 4, Twenty-four Pergunnahs.

#### 1. Jessore District.

DISTRICT JESSORE. 1855 to '59. Scale, 4 miles to 1 inch; size, 26 inches by 38; price 4s.

PERGUNNAH or MAIN CIRCUIT Maps of DISTRICT JESSORE. 1855 to 1859. Scale, 1 mile to 1 inch; Nos. 1 to 22; on 13 sheets including a General Map of the District on a scale of 4 miles to 1 inch; price 21. 128.

No. 1. (Purgunnahs Mahomudshahee and 23 others.)

- " 2. (Purgunnahs Mahomudshahee and 22 others.)
- " 3 and 5. (Purgunnahs Mahomudshahee and 16 others.)
- ", 4 and 7. (Purgunnahs Mahomudshahee and 11 others.) ", 6. Purgunnah Nuldee, &c.

- " 8 and 10. Purgunnahs Nuldee, Ishubpoor, &c.
- " 9 and 11. Purgunnahs Saidpoor, Chingootia, &c.
- 12. Purgunnahs Dantia, Ramchunderpoor, &c. 22
- 13, 14, 19, and 20. Purgunnahs Shahosh, Moloee, &c. (District Jessore " and Soonderbuns.)
- " 15 and 16. Purgunnahs Hogla, Cheeroolea, Modhodea, and Rangdea, &c.
- ,. 17 and 18. Purgunnahs Hogla, Madhodea, and Selimabad.
- 21 and 22. Purgunnah Selimabad.

#### 2. Nuddea District.

#### DISTRICT of NUDDEAH. 1851 to 1855. Scale, 4 miles to 1 inch; size, 38 inches by 26; price 4s.

#### PERGUNNAH or MAIN CIRCUIT Maps of DISTRICT NUDDEAH. 1851 to 1855. Scale, 1 mile to 1 inch; Nos. 1 to 10; on 11 sheets, including a General Map of the District on a scale of 4 miles to 1 inch; price 31. 4s.

- No. 1. Purgunnahs Ookrah and Chowrassee.
- 2. Haveleeshur and Panchnoor. 99
- 3. Sreenuggur, Koosdah, Saestanuggur, and Ameerpoor. ,,
- 4. Bugwan, Plassey, Oomurpoor, Muhutpoor, Khosalpoor, and Belgong. 22
- 5. Moolghur, Baugmarah, and Kullara Hoseinpoor. "
- 6. Huldoh, Alumpoor, Joypoor, and Sooltanpoor. ,,
- 7. Ookrah, Chacklah, Kishennuggur, and Turuf Nuddeah. "
- 8. Mamjooanee, Muttearee, Oomurpoor, and Fyzoolapoor. .,
- 9. Sahaoojul and Guznobeepoor.
- ,, 10. Rajpoor.

CIVIL STATION of KISHNAGHUR. 1853–54. (NUDDEAH DISTRICT.) Scale, 12 inches to 1 mile; size, 27 inches by 40; price 2s. Surveyed under Major R. Smyth, Revenue Surveyor, by Mr. R. Ivey, Assistant Revenue Surveyor.

#### 4. Twenty-four Pergunnahs District.

Map of the DISTRICT of 24 PERGUNNAHS, surveyed by Capt. R. Smyth, Revenue Surveyor, 1847 to 1852: Scale, 4 inches to 1 mile ; size, 27 inches by 34; price 4s.



- Portion of the DISTRICT of 24 PERGUNNAHS, comprising the Jurisdiction of the Baraset Magistrate. 1848 to 1852. Scale, 1 mile to 1 inch; in four parts, size of each, 30 inches by 37; price 12s.
- Map of the Portion of the DISTRICT 24 PERGUNNAHS, comprising the Jurisdiction of the Allipoor Magistrate. Surveyed by Capt. R. Smyth, Revenue Surveyor, 1847 to 1852. Scale, 1 mile to 1 inch; on 8 sheets joined together; size, 70 inches by 48; price 12s.
- Plan of CALCUTTA, from actual Survey in the Years 1847–1849, by Frederic Walter Simms, F.B.A.S., F.G.S., M. Inst. C.E., Civil Engineer, Consulting Engineer to the Government of India. The Suburbs of the Town are from surveys subsequently furnished by Major H. L. Thuillier, Deputy Surveyor-General of India, &c., executed by himself and Capt. R. Smyth, Revenue Surveyor. Revised to 1857. Reduced and engraved by J. and C. Walker. Scale, 390 feet to 1 inch : on 4 sheets; size complete, 4 feet by 71; price 16s.

# VII. PATNA PROVINCE.

Including the Districts of -1, Gayah; 2, Patna; 8, Sarun; 4, Shahabad; 5, Tirhoot.

#### General Map.

Image: Application of SOUTH BEHAR, comprising the Districts of Behar,Shahabad and Patna.Surveyed during the years 1841 to 46, by Capt. H. V.Stephen, Lieuts. Wm.Maxwell and W. S. Sherwill, Revenue Surveyors.Scale,4 miles to 1 inch ; on 2 sheets ; size, 39 inches by 54 ; price 8s.

#### 1. Behar (or Gayah) District.

- Map of the DISTRICT of BEHAR, surveyed by Capt. H. V. Stephen, 19th Regiment Native Infantry, and Lieut. W. S. Sherwill, 66th Regiment Native Infantry, Revenue Surveyors in 1841, '42, '43, and '44. Scale, 4 miles to 1 inch; size, 24 inches by 53; price 6s.
- Map of the DISTRICT of BEHAR, surveyed by Capt. H. V. Stephen, 19th Regiment Native Infantry, and Lieut. W. S. Sherwill, 66th Regiment Native Infantry, in seasons 1841-2-3-4. Scale, 1 mile to 1 inch; on 35 sheets; size, about 7½ feet by 14; with a separate Index Map; price 20s.
- Map of the CITY of GYA (Gayah) and SAHIB GUNGE. Surveyed in 1843 by Lieut. Walter S. Sherwill, Assistant Revenue Surveyor. Scale, 8 inches to 1 mile; size, 84 inches by 26; price 2s.

#### 2. Patna District.

- Map of the DISTRICT of PATNA. Surveyed by Lieut. W. Maxwell, Bengal Artillery, Revenue Surveyor, in 1841, '42, '43. Scale, 4 miles to 1 inch; size, 24 inches by 32; price 4s.
- Map of the DISTRICT of PATNA, surveyed in seasons 1841, '42, '43, by Lieut. W. Maxwell, Revenue Surveyor. Scale, 1 mile to 1 inch; size, 55 inches by 92; price 16s.
- CITY of PATNA. 1865-66. Scale, 10 inches to 1 mile; size, 26 inches by 32; price 2s.
- Plan of the CIVIL STATION of BANKIPOOR, District Patna. 1864-5. Scale, 10 inches to 1 mile; on 2 sheets; size, 26 inches by 56; price 4s.

#### 3. Sarun District.

- Map of the DISTRICT of SARUN, comprising Sircars Sarun and Chumparum. Surveyed by Lieut. W. Maxwell, Bengal Artillery, and Mr. Alex. Wyatt, Revenue Surveyors, in 1843, '44, '45, and '46. Scale, 4 miles to 1 inch; size, 39 inches by 30; price 4s.
- Map of the DISTRICT of SARUN, comprising Sircars Sarun and Chumparun. Surveyed by Lieut. W. Maxwell, Bengal Artillery, Revenue Surveyor, and Mr. A. Wyatt, Officiating Revenue Surveyor, in 1843, '44, '45, '46, '47, and '48. Scale, 1 mile to 1 inch; on 28 sheets, with a separate Index Map; price 24s.

#### 4. Shahabad District.

- Map of the DISTRICT of SHAHABAD. Surveyed by Lieut. W. S. Sherwill, 66th Regiment Native Infantry, Revenue Surveyor, in 1844, '45, and '46. Scale, 4 miles to 1 inch; size, 29 inches by 39; price 4s.
- Map of the DISTRICT of SHAHABAD. Surveyed by Lieut. W. S. Sherwill, 66th Regiment Native Infantry, Revenue Surveyor, 1844, '45, and '46. Scale, 1 mile to 1 inch; on 16 sheets, with a separate Index Map; price 20s.

#### 5. Tirhoot District.

- Map of the DISTRICT of TIRHOOT. Surveyed by Mr. Alex. Wyatt, Revenue Surveyor, in 1846, '47, '48, and '49. Scale, 1 mile to 1 inch; on 25 sheets (with an Index Map on the scale of 4 miles to 1 inch, on 2 sheets); size of each, 22 inches by 28; price 25s.
- Map of the DISTRICT of TIRHOOT. Surveyed by Mr. Alex. Wyatt, Revenue Surveyor, in 1846, '47, '48, and '49. Scale, 4 inches to 1 mile; size 33 inches by 42; price 4s.
- DISTRICT of TIRHOOT. 1846 to 1849. Scale, 2 miles to 1 inch; on 6 sheets; size, 66 inches by 68; price 24s.

# VIII. RAJSHAYE PROVINCE.

Including the Districts of—1, Bograh; 2, Dinagepoor; 8, Maldah; 4, Moorshedabad; 5, Pubnah; 6, Rajshaye; 7, Rungpoor.

1, 2. Bograh and Dinagepoor Districts.

DISTRICTS DINAJPOOR and BOGRAH, 1857 to '61. Scale, 4 miles to 1 inch; size, 42 inches by 44; price 4s.

PERGUNNAH or MAIN CIRCUIT Maps of DISTRICTS DINAJPOOR and BOGRAH. 1857 to '61. Scale, 1 mile to 1 inch; Nos. 1 to 18; on 18 sheets, including a General Map of the Districts, on a scale of 4 miles to 1 inch; price 3l. 12s.

No.	1.	Purg	unnahs	Poostul	l and	Cł	10wrah.
-----	----	------	--------	---------	-------	----	---------

110.	T. T. MI	Ramano	L'OUSULI AND CHUMIAN.
No.	2.	- "	Juhangeerpoor and Moseedah.
Nos.	3&4.	*	Kordoho, Suntosh, and Khurael.
No.	5.	**	Suntosh.
Nos.	6 & 8.	92	Pulladassee, Kangore, Futtehjungpoor, &c.
No.	7.		Sushbeer, Debeekote, and Mudnabatee.



No. 9. Purgunnahs Sooltanpoor, Gillahbaree, Khastalook, and Surhutta.

No. 10. Deorah and Surooppoor. ,, No. 11. Panjrah. ,, No. 12. Beejoynuggur, Bajitpoor, and Malligaon. " No. 13. Dhanjar, &c. " No. 14. Delwarpoor, Surhurmankole, &c. " No. 15. Tajpoor, Mohusan, &c. 33 No. 151. Jhapartoil, &c. " No. 16. Deora, Noorpoor, Behinagar, Maldooar, Khalara, &c. " No. 17. Dehatta. " No. 18. Salbaree. ,,

# 3. Maldah District.

Map of the DISTRICT of MALDAH, surveyed by Mr. J. J. Pemberton, Revenue Surveyor, in 1847, '48, and '49. Scale, 4 miles to 1 inch; size, 30 inches by 21; price 4s.

#### 4. Moorshedabad District.

DISTRICT MOORSHEDABAD. 1852 to 1855. Scale, 4 miles to 1 inch; size 34 inches by 27; price 4s.

PERGUNNAH, or MAIN CIRCUIT Maps of DISTRICT MOORSHEDABAD. Surveyed by Captain Walter S. Sherwill, Captain J. E. Gastrell, and others. 1852 to '55. Scale, 1 mile to 1 inch; Nos. 1 to 11; on 12 sheets, including a General Map of the District, on a scale of 4 miles to 1 inch; price 30s.

NO. 1.	Furgunnans	Furkhabad, Khanjole, and Dushazaree.				
No. 2.	"	Kasimnuggur, Mungulpoor, Rajshaye, Chungnuddea,				
		Jowar-Ibrahimpoor, Sooltanoojial, and Gunkur.				
No. 3.	"	Nowanuggur, Dhawa, Khoonrpurtap, and Chukleh-				
		Bonhat.				
No. 4.	"	Sherpoor, Behroul, &c.				
No. 5.	>>	Chandpoor and Gysabad.				
No. 6.	>>	Kasheepoor, Shumushkhanee, &c.				
No. 7.	,,	Goas.				
No. 8.	>>	Putkabaree.				
No. 9.	*	Koolbureea, Asudnuggur, &c.				
No. 10.		Khurgaon and Mahlundee.				
No. 11.		Futteh-Singh, &c.				

- CANTONMENT and ENVIRONS of BERHAMPOOR (Burhampore). Scale, 8 inches to 1 mile; on 6 sheets; size of each, 30 inches by 22; price 8s.
- The CITY of MOORSHEDABAD, surveyed in season 1853-4, under the superintendence of Captain J. E. Gastrell, Officiating Revenue Surveyor. Scale, 8 inches to 1 mile; size, 40 inches by 27; price 2s.

#### 5. Pubnah District.

DISTRICT PUBNAH. 1853 to '55. Scale, 4 miles to 1 inch; size, 32 inches by 26; price 2s.

#### 6. Rajshaye District.

DISTRICT RAJSHAHEE (Rajshaye). 1848 to 1851. Scale, 4 miles to 1 inch; size, 22 inches by 30; price 4s.

PLAN of RAMPOOR BAULEAH. 1867, '68. Scale, 16 inches to 1 mile; on 4 sheets; size of each, 42 inches by 62; price 6s.

# 7. Rungpoor District.

- DISTRICT RUNGPOOR, including the independent State (or Native Principality) of Kooch-Behar.\* 1856 to '60. Scale, 4 miles to 1 inch; size, 52 inches by 10; price 4s.
- PERGUNNAH or MAIN CIRCUIT Maps of DISTRICT RUNGPOOR. 1856 to '60. Scale, 1 mile to 1 inch; Nos. 2 and 4 to 22; on 18 sheets, including a General Map of the District and Kooch-Behar, on a scale of 4 miles to 1 inch; price 31. 12s.
  - No. 2. Purgunnah Pateeladuha.

No.	4.	"	Bahirbund.
37	-		70 1 11 4 7

- No. 5. Burrobilla, Amdahar, &c. "
- Koondee, Butasun, &c. No. 6. "
- No. 7. Pyrabund, Andwa, &c. ,,
- No. 8. Bahirbund. "
- No. 9. Bahirbund, &c. "
- No. 10. Bheturbund, Bahirbund, Goybarree, &c. ,,
- No. 11. Kakeena, Pangah, &c. ,,
- Futtehpoor, Munthona, Bamundanga, &c. No. 12. "
- No. 13. Kakeena, Kazeerhat, &c. "
- No. 14. Patgram. "
- No. 15. Kazeerhat, Tepah, Kakeena, &c. "
- No. 16. Koondee and Surooppoor, &c. ,,
- No. 17. Kazeerhat.

Nos. 18, 19. Purgunnahs Chukla-Bodah, Kazeerhat, and Bykuntpoor.

Nos. 20, 21, 22. Purgunnahs Bykuntpoor, Bodah, &c.

# THE THREE NON-REGULATION PROVINCES OF THE LOWER PROVINCES.

1. Assam; 2. Chota Nagpore; 3. Cooch-Behar.

#### 1. ASSAM.

Including the Districts of-1, Cossyah and Jynteah Hills; 2, Durrung; 3, Kamroop (Gowhatty); 4, Luckimpoor; 5, Naga Hills; 6, Nowgong; 7, Seebsagur.

# 1. Cossyah and Jynteah Hills District.

# COSSYAH and GARROW HILLS (Khasia and Garo) Topographical Survey. (Note.—Cossyah is in Assam Province, Garrow is in Cooch-Behar Province.) Photozincographed edition. Scale, 1 mile to 1 inch; to be completed in 37 sheets; size of each, 24 inches by 36; price 2s. each. The following are published :-

Nos. 11, 12, 13, 15, 16, 17, 21, 22.

The same reduced to a scale of 2 miles to 1 inch. Nos. 12, 16 and 17 on one sheet, 19, 23, 24, 26.

Index to the sheets of the Cossyah and Garrow Hills Survey. Scale. 32 miles to 1 inch; size, 16 inches by 24; price 6d.

\* Now part of the non-regulation Province of Cooch-Behar. See below.

Digitized by Google

#### BENGAL PRESIDENCY :--- I. THE LOWER PROVINCES.

6. Nowgong District.

DISTRICT NOWGONG, Central Assam. 1835, '36, and '37. Scale, 4 miles to 1 inch ; size, 27 inches by 40 ; price 2s.

# 7. Seebsagur District.

Map of the DISTRICT of SEEBPOOR (or Seebsagur), Upper Assam. Surveyed by Mr. J. Thornton, Revenue Surveyor, in 1839, '40, '41, '42. Scale, 4 miles to 1 inch; size, 27 inches by 32; price 4s.

## 2. CHOTA NAGPORE.

Including the Districts of-1, Chota Nagpore; 2, Hazareebagh; 3, Lohardugga; 4, Maunbhoom; 5, Singhbhoom; and ten Native Mehals.

CHOTA NAGPORE, TOPOGRAPHICAL SURVEY. Scale. 

scale. Scale, 16 miles to 1 inch; size, 27 inches by 30; price 6d.

CHOTA NAGPORE SURVEY. Degree sheets. Scale, 4 miles to 1 inch; to be completed in 14 sheets; size of each, 27 inches by 20; price 1s. each. Sheet 10 only is published.

#### 1. Chota Nagpore District.

CIVIL STATION of RANCHEE, and CANTONMENT of DORUNDAH. Scale, 8 inches to 1 mile; on 2 sheets; size, 36 inches by 30; price 2s.

#### 4. Maunbhoom District.

Skeleton Map of DISTRICT MANBHOOM. 1862 to 1867. Scale, 4 miles to 1 inch ; on 4 sheets ; size, 34 inches by 44; price 6s.

#### 3. COOCH-BEHAR.

Including the Districts of—1, Cooch-Behar; 2, Darjeeling; 3, Garrow Hills; 4, Goalpara, with Eastern Dooars; 5, Western Dooars.

1. Cooch-Behar District. See Rungpoor and Cooch-Behar.

#### 2. Darjeeling District.

- HILL TERRITORY of BRITISH SIKKIM, District Darjeeling. 1861 to 1867. Scale, 1 mile to 1 inch; on 1½ sheet; size, 28 by 7 by 86 by 6 inches; price 3s.
- **ROUGH INDEX MAP of BRITISH SIKKIM, District Darjeel**ing. Surveyed by Major J. L. Sherwill, Rev. Sur., and Mr. E. T. S. Johnson, Assist. Rev. Sur. 1861 to 1867. Scale, 2 inches to 1 mile; on 3<sup>2</sup>/<sub>4</sub> sheets; price 10s.



- Map of BRITISH SIKKIM, comprising the Darjeeling Hill Territory and two Morung Purgunnahs. Surveyed by Captain W. S. Shewill, Revenue Surveyor, in 1852. Scale, 4 miles to 1 inch; size, 24 inches by 20; price 2s.
- HILL TERRITORY of BRITISH SIKKIM, District Darjeeling. 1861 to 1867. By E. T. S. Johnson, Assistant Revenue Surveyor. Scale, 2 inches to 1 mile : on 5 sheets; size of each, 27 inches by 30; price 12s.
- MAIN CIRCUIT No. 1, DALING SUBDIVISION, District Darjeeling, surveyed in seasons 1865-6, and 1867. By E. T. S. Johnson and P. Cowley. Scale, 2 inches to 1 mile: on 2 sheets; size, 54 inches by 40; price 4s.
- MAIN CIRCUIT Nos. 2 and 3, DALING SUBDIVISION, District Darjeeling, surveyed in seasons 1865-6, and 1867. By E. T. S. Johnson, P. Cowley, and Native Assistants. Scale, 2 inches to 1 mile: on 2 sheets; size, 54 inches by 39; price 4s.
- MAIN CIRCUITS Nos. 1, 2, 3, 4, and 5, PURGUNNAHS HATTIGHEESA and PATTURGHATTA (in) District Darjeeling. 1863-4, and 1865. Scale, 2 inches to 1 mile; on 4 sheets; size, 58 inches by 52; price 8s.
  - 3. Garrow Hills District. See Cossyah and Jynteah District.

# 4. Goalpara District.

DISTRICT GOALPARA, Lower Assam (transferred to Cooch-Behar Division in 1867-8). 1849 to 1854. Scale, 4 miles to 1 inch; size, 30 inches by 40; price 4s.

# THE NATIVE PRINCIPALITIES OF THE LOWER PROVINCES—CUTTACK MEHALS.

- KILLAH HINDOLE, Cuttack Tributary Mehals. Surveyed under the superintendence of Lieut.-Col. G. H. Saxton, in charge Ganjam and Orissa Topog. Survey. Seasons 1851 to '53. Scale, 2 miles to 1 inch; size, 16 inches by 21; price 2s.
- KILLAH TALCHEER, Cuttack Tributary Mehals. Surveyed under the superintendence of Lieut.-Col. G. H. Saxton and Captain G. C. Depree, in charge Ganjam Topog. Survey. Seasons 1853 to '57 and 1860, '61. Scale, 1 mile to 1 inch; on 2 sheets; size, 42 inches by 34; price 4s.
- KILLAH UNGOOL (Angool), Cuttack Tributary Mehals. Surveyed under the superintendence of Lieut.-Col. G. H. Saxton, in charge Ganjam and Orissa Topog. Survey. Seasons 1853 to '54. Scale, 1 mile to 1 inch; on 4 sheets, size, 56 inches by 44; price 5s.

# II. THE NORTH-WEST PROVINCES.

Including five Regulation Provinces, viz., Agra, Allahabad, Benares, Meerut, and Rohilcund; three Non-Regulation Provinces, viz., Ajmere, Jhansi, and Kumaon; and three Native Principalities, viz., Gurwhal, Rampore, and Shahpoora in Rajpootana. Only the following are at present on sale :---

# General Maps.

Plan of the COUNTRY bordering the GREAT TRUNK ROAD between BENARES and DELHI, based upon the Great Triangulation and Revenue Survey Operations to 1857. With a Polymetrical Table of Distances in the Bengal Presidency and the names of the Staging Bungalows from Benares to Delhi and Agra to Nurbudda River, with the distances between them. Scale, 8 miles to 1 inch; size 41 inches by 52; price 8s.

# II. ALLAHABAD PROVINCE.

Including the Districts of—1, Allahabad; 2, Banda; 3, Cawnpore; 4, Futtehpore; 5, Humeerpoor; 6, Jounpoor.

#### 1. Allahabad District.

CANTONMENT, CITY, and ENVIRONS of ALLAHABAD. 1867-8. Scale, 6 inches to 1 mile; on 6 sheets; size, 22 inches by 30; price 8s.

#### 3. Caunpore District.

CAWNPOOR, CANTONMENT, CIVIL STATION, CITY, and ENVIRONS. 1867, '68. Scale, 6 inches to 1 mile; on 4 sheets; size, 54 inches by 50; price 8s.

#### **III. BENARES PROVINCE.**

Including the Districts of-1, Azimgurh; 2, Benares; 3, Bustee; 4, Ghazeepoor; 5, Goruckpore; 6, Mirzapore.

#### 2. Benares District.

CANTONMENTS of SIKROL and PANDYPOOR; also the CIVIL STATION and CITY of BENARES. Season 1867-8. Scale, 6 inches to 1 mile; on 2 sheets; size, 42 inches by 50; price 8s.

# 6. Mirzapore District.

Map of the DISTRICT of MIRZAPOOR, surveyed by Capt. Robert Wroughton, Revenue Surveyor, in 1840-1. Scale, 4 miles to 1 inch; size, 34 inches by 26; price 2s.

Plan of the TOWN and FORT of CHUNAR (commonly called Chandalgarh), in the District of Mirzapur, N.W.P. Scale, 6 inches to 1 mile; size, 24 inches by 22; price 2s.

#### V. ROHILCUND PROVINCE.

Including the Districts of-1, Bareilly; 2, Bijnour; 3, Budaon; 4, Moradabad; 5, Shahjehanpore; 6, Terrai pergunnahs.

#### 1. Bareilly District.

CANTONMENTS, CITY, and ENVIRONS of BAREILLY. Scale, 6 inches to 1 mile; on 2 sheets; size, 40 inches by 50; price 6s. 80

# THE NON-REGULATION PROVINCES OF THE NORTH-WEST PROVINCES.

#### 1, Jhansi; 2, Kumaon; 3, Ajmere.

# JHANSI PROVINCE.

Including the Districts of-1, Jaloun; 2, Jhansi; 3, Lullutpoor.

### 2, 3. Jhansi and Lullutpoor.

DISTRICTS of JHANSEE and LULUTPOOR, with portions of HUMEERPOOR and JALAON, and the Native States of TEHREE or OORCHA, &c., in Bundelcund, exhibiting the Revenue Survey operations during seasons 1852, '53 to '56, '57, and '58, '59 to '60, '61. Scale, 4 miles to 1 inch; size, 50 inches by 44; price 6s.

# KUMAON PROVINCE.

Including the Districts of Kumaon and Gurhwal.

- Map of KUMAON and BRITISH GURHWAL, compiled in the Office of the Surveyor-General of India, with the latest additions from the researches of Capt. Henry Strachey in 1846, and Lieut. Richard Strachey, Engineer, in 1849, Calcutta, April 1850. Scale, 8 miles to 1 inch; size, 34 inches by 31; price 5s.
- Topographical Sketch of the METALLIFEROUS DISTRICTS of KUMAON and GURHWAL. 1855. Scale, 4 miles to 1 inch; size, 26 inches by 20; price 1s.

# AJMERE PROVINCE.

Including the Districts of Ajmere and Mairwarra.

- Map of the DISTRICTS of AJMERE and MAIRWARA, surveyed by Lieut. D. C. Vanrenen, Bengal Artillery, Revenue Surveyor, in 1847 and 1848. Scale, 4 miles to 1 inch; size, 34 inches by 32; price 2s.
- Map of the DISTRICT of AJMERE, surveyed by Lieut. D. C. Vanrenen, Bengal Artillery, Revenue Surveyor, in 1847 and 1848. Scale, 2 miles to 1 inch; size, 47 inches by 44; price 4s.

# NATIVE PRINCIPALITY.

RAMPOOR JAGEER, 1864, '65, '66 (North-West Provinces Revenue Survey). Scale, 4 miles to 1 inch; size, 24 inches by 18; price 2s.

Digitized by Google

# III. OUDE.

Including four Divisions or Provinces ; viz., Cheetapore, Fyzabad, Lucknow, and Roy Bareilly, subdivided into twelve Districts. Only the following are at present on sale :--

#### General Map.

OUDE REVENUE SURVEY. Scale, 1 inch to 1 mile. To be completed in 53 sheets; size of each, about 27 inches by 40; price 3s. each. The following are published :---

Sheets 1, 2, 3, 4, 5, 6, 7, 8, 9, 10, 11, 12, 13, 14, 15, 16, 17, 18, 19, 20, 21, 22, 23, 24, 29, 30, 31, 32, 33, 34, 35, 36, 43, 44, 45, 46. Index map, price 6d.

- Scale. 6 inches to LUCKNOW CANTONMENTS. 1867. 1 mile; on 4 sheets; size of each, 22 inches by 30; price 12s.
- CITY of ROY BAREILLY; CANTONMENT of ROY BAREILLY. 1862-3. Scale of each, 10 chains to 1 inch: on 1 sheet; size, 27 inches by 88; price 2s.
- CIVIL STATION of SOOLTANPOOR, with the Villages of of Gora-barrack and Khyrabad. Scale, 10 chains to 1 inch ; size, 26 inches by 30 ; price 2s.

# IV. PUNJAB.

Including ten Divisions or Provinces ; viz., Amritsir, Delhi, Derajat, Hissar, Julinder, Lahore, Mooltan, Peshawur, Rawul-Pinde, Umballa ; also several native principalities.

#### General Maps.

- PUNJAB MAP in eight sections. Compiled from the Topographical and Revenue Surveys, based on the Great Triangulation, and published under the direction of Colonel H. L. Thuillier, R.A., F.R.S., &c., Surveyor-General of India.
  - - Shahpoor.
    - Section 3. Leia, Shum Plain, Jhung, Mooltan, and Bahawalpoor.
    - Section 4. Mithankote, Jesulmeer, and Bikaneer.
    - Section 6. Lahore, Poonch, Shipki, and Pangong Lake.
    - Section 7. Jalindhur, Gurhwal, and Hissar.
- Map of the PUNJAB, WESTERN HIMALAYA, and adjoining parts of THIBET, from recent surveys, and based upon the Trigonometrical Survey of India. Compiled by order of the Honourable Court of Directors of the East India Company, by John Walker, Geographer to the Company. 2nd edition. London, 1859. Scale, 16 miles to 1 inch ; size, 34 inches by 40; price 12s.
- Map of the PUNJAB and adjoining COUNTRIES, compiled from existing materials in the Office of the Surveyor-General of India. Calcutta, January 1854. Scale, 16 miles to 1 inch ; size, 40 inches by 39; price 8s.

#### North-west Frontier.

- Map of the COUNTRIES on the NORTH-WEST FRONTIER of INDIA. Compiled chiefly from the surveys of Lieut. J. Wood, Indian Navy; Major R. Leech, of the Engineers on the Bombay Establishment; and from surveyed routes received by the Court of Directors from the Government of Bombay, executed under the superintendence of Lieut.-Col. Neil Campbell, Quartermaster-General of that establishment. By John Walker, Geographer to the East India Company. London, 1844. Scale, 12 miles to 1 inch; size, 52 inches by 40; price 16s.
- Sketch Map of the NORTH-WEST FRONTIER of the PUNJAB, illustrating the Political Relations of the British Government with the dependent and independent tribes. Calcutta, 1866. Scale, 16 miles to 1 inch; size, 34 inches by 26; price 3s.
- COUNTRY of the MAHSOOD WUZEERIS, surveyed during the expedition April-May 1860, under Brigadier-General Chamberlain, C.B. Scale, 2 miles to 1 inch; size, 35 inches by 32; price 3s.

#### North-East Punjab and Gurwhal, N.W.P.

- Topographical Survey of PART of the HIMALAYA MOUN-TAINS and adjacent PLAINS, on the basis of the Great Trigonometrical Survey of India, North-west Himalaya Series. In 14 sections, each comprising a square degree. Scale, 4 miles to 1 inch. Surveyed during the years 1848 to 1854, under the superintendence of Lieut.-Col. A. S. Waugh, Engineer, F.R.S., F.R.G.S., Honorary Associate of the Berlin Geographical Society, Surveyor-General of India, and Superintendent G. T. Survey, by the surveyors and assistant surveyors whose names are recorded on the sheets. 1860. On 15 sheets, including Title and Index Map; size of each, 24 inches by 21; price 30s., also half-bound in one vol. 40s.
- The SUB-HIMALAYAN COUNTRY between the rivers GANGES and RAVEE. Scale, 8 miles to 1 inch; size, 27 inches by 24; price 4s.
- The TEA LOCALITIES (Plantations) in the PUNJAB and NORTH-WEST PROVINCES. Compiled from information furnished by Dr. Jameson, Superintendent of Government Botanical and Tea Gardens. 1862. Scale, 16 miles to 1 inch; size, 32 inches by 10; price 4s.

### Punjab Campaigns.

A Sketch of the SCENE of OPERATIONS of the BRITISH ARMY on the SUTLEJ, under the personal command of General Sir Hugh Gough, Bart., G.C.B., Commander-in-Chief, &c., &c., against the Sikh forces, in 1845 and 1846, together with plans of the Battles of Moodkee, Ferozshuhur, Aliwal, and Sobraon, and of Lahore, and its environs. Compiled by Lieut.-Col. W. Garden, C.B., Quartermaster-General of the Army. Scale, 4 miles to 1 inch; size, 40 inches by 27; price 4s.

#### I. AMRITSIR DIVISION (PROVINCE).

Including the Districts of-1, Amritsir; 2, Goordaspoor; 3, Sealkote.

#### General Map.

- Map of the UMRITSUR (Amritsir) DIVISION, shewing-I. General Features, Hill and Plain. II. Rivers, Streams, and Canal. III. Railway and Roads of every class. IV. Ferries and Bridges. V. Rest Houses and Encamping Ground. VI. Sites of Tehseel and Police Offices. VII. Limits of Fiscal and Civil Divisions. With an account of the places of interest in the Plains and an explanation of the Hill Division. These details are from a map prepared by F. A. Prinsep, Deputy Commissioner of Sealkote, 1863. Scale, 4 miles to 1 inch ; size, 32 inches by 30; price 4s.
- LAHORE DIVISION comprising the Districts of Goordaspoor, Umritsir, Lahore, Sealkote, and Goojranwaluh, Punjab Proper. 1850 to 1855. Scale, 4 miles to 1 inch; size, 48 inches by 48; price 8s.

\*\_\* This map now represents chiefly Amritsir Division, and besides only two-thirds of Lahore Division.

#### District Maps.

1. Amritsir District.

DISTRICT UMRITSUR (Amritsir) Punjab Proper. 1850 to 1853. Scale, 2 miles to 1 inch ; size, 45 inches by 37 ; price 6s.

2. Goordaspoor District.

DISTRICT GOORDASPOOR, Punjab Proper. 1850 to 1852. Scale, 2 miles to 1 inch ; size, 38 inches by 28; price 6s.

GOORDASPOOR DISTRICT, Punjab Proper. Scale, 1 mile to 1 inch ; on 6 sheets ; size of each, 40 inches by 27 ; price 12s.

3. Sealkote District.

DISTRICT SEEALKOT, Punjab Proper. 1851 to 1853. Scale. 2 miles to 1 inch; size, 34 inches by 31; price 6s.

#### II. DELHI DIVISION.

Including the Districts of-1, Delhi; 2, Goorgaon; and 3, Kurnal.

**CANTONMENT**, CITY, and ENVIRONS of DELHI. 1867-8. Scale, 6 inches to 1 mile; on 4 sheets; size, 50 inches by 32; price 8s.

# III. DERAJAT DIVISION.

Including the Districts of-1, Bunnoo ; 2, Dera Ghazee Khan ; 3, Dera Ismael Khan.

1, 3. Bunnoo and Dera Ismael Khan District.

DISTRICTS BUNNOO and DERAH ISHMAEL KHAN, with the Kabul Kheyl and Mahsood Wuzeree Hills, Upper Derahjut. 1856 to 1861. With a table of latitudes, longitudes, and heights of stations; also topographical notes. Scale, 4 miles to 1 inch; size, 60 inches by 43; price 12s. (5968.)

С

2. Dera Ghazee Khan District.

DISTRICT DERA GHAZEE KHAN, Lower Derajat. 1856 to 1859. With a table of latitudes, longitudes, and heights of stations and peaks; also topographical notes. Scale, 4 miles to 1 inch; size, 63 inches by 38; price 12s.

# **V. JULINDER DIVISION.**

Including the Districts of-1, Hoshiarpur; 2, Julinder; and 3, Kangra; with the Sub-Districts of Kooloo, Lahoul, and Spiti.

#### General Map.

The TRANS-SUTLEJ (now JULINDER) DIVISION, comprising the Districts of Jalundhur (Julinder), Hoshyarpoor, and Kangra. 1847 to 1852. Scale, 4 miles to 1 inch; size, 33 inches by 36; price 8s.

# 1. Hoshiarpur District.

Map of the DISTRICT of HOSHIYARPOOR, surveyed by Lieuts. W. C. Hutchinson and T. C. Blagrave, Revenue Surveyors, in 1847, '48, and '49. Scale, 2 miles to 1 inch; size, 47 inches by 40; price 4s.

#### 2. Julinder District.

Map of the DISTRICT of JALINDHUR (Julinder), surveyed by Lieut. J. R. Becher, W. C. Hutchinson, and T. C. Blagrave, Revenue Surveyors in 1846, '47, '48. Scale, 2 miles to 1 inch; size, 30 inches by 40; price 4s.

# VI. LAHORE DIVISION.

Including the Districts of-1, Ferozepore ; 2, Gujuru Walla ; and 3, Lahore.

Lahore Division, General Maps. See Amritsir.

#### 1. Ferozepore District.

#### CANTONMENT and ENVIRONS of FEROZEPOOR. 1868, '69. Scale, 6 inches to 1 mile; on 4 sheets; size, 62 inches by 50; price 8s.

#### 2. Gujuru Walla District.

DISTRICT GOOJRANWALUH, Punjab Proper. 1852 to 1855. Scale, 2 miles to 1 inch; size, 40 inches by 40; price 4s.

#### 3. Lahore District.

DISTRICT of LAHORE, Punjab Proper. 1851 to 1853. Scale, 2 miles to 1 inch; size, 54 inches by 48; price 8s.

Plan of the CITY and ENVIRONS of LAHORE, showing the Civil Station of Anarkullee and the Cantonment of Meean Meer. Scale, 880 feet to 1 inch (or 6 inches to 1 mile); on 6 sheets; size of each, 23 inches by 34; price 10s.



## VII. MOOLTAN DIVISION.

Including the Districts of-1, Jhung; 2, Montgomery, formerly Googaira; 3, Mooltan; 4, Mozuffurgurh.

General Map.

MOOLTAN DIVISION, comprising the Districts of Googaira, Jhung, Mooltan, and Mozzuffurgurh, Punjab Proper. 1855 to 1858. Scale, 4 miles to 1 inch; size, 54 inches by 70; price 12s.

### 1. Jhung District.

DISTRICT JHUNG, Punjab proper. 1854 to 1856. Scale, 2 miles to 1 inch; size, 58 inches by 66; price 10s.

#### 2. Montgomery District.

DISTRICT GOOGAIRA (now MONTGOMERY), Punjab proper. 1853 to 1856. Scale, 2 miles to 1 inch; size, 60 inches by 58; price 6s.

# 3. Mooltan District.

DISTRICT MOOLTAN, Punjab proper. 1855 to 1858. Scale, 2 miles to 1 inch; size, 50 inches by 58; price 10s.

#### 4. Mozuffurgurh District.

DISTRICT MOZUFFURGURH, Punjab proper. 1855 to 1857. Scale, 2 miles to 1 inch; size, 72 inches by 56; price 10s.

# VIII. PESHAWUR DIVISION.

Including the Districts of :---1, Husara; 2, Kohat; and 3, Peshawur.

## 1. Huzara District.

- MILITARY Map of HAZARA, surveyed by Lieut. D. G. Robinson, Engineers, in 1848-9. Revised and adjusted under the directions of Lieut. Col. A. S. Waugh, Surveyor-General of India, on the basis of the Great Trigonometrical Survey of India in 1854-5. Scale, 2 miles to 1 inch; on 3½ sheets; size, 54 inches by 60; price 8s.
- ATTOCK FORT and ENVIRONS. 1868-9. Scale, 6 inches to 1 mile; size, 20 inches by 27; price 2s.
- ABBOTTABAD CANTONMENT and ENVIRONS. 1868, '69. Scale, 6 inches to 1 mile ; size, 21 inches by 25 ; price 2s.
- **ROUGH SKETCH** Map of the BLACK MOUNTAIN and COUNTRY adjoining UGBORE. September 1868. By Lieut.-Col. H. C. Johnstone, Revenue Surveyor attached to the Hazara Field Force. Scale, 2 miles to 1 inch; size, 40 inches by 27; price 4s.
- Map to Illustrate the Operations of the HUZARUH FIELD FORCE under Major-General A. Wilde, C.B., C.S.I. October 1868. Surveyed by Lieut.-Col. H. C. Johnstone, and assistants. Scale, 2 miles to 1 inch; size, 22 inches by 22; price 2s.

c 2

# 3. Peshawur District.

# NOWSHERA, CANTONMENT, TOWN, and ENVIRONS. 1866, '67. Scale, 6 inches to 1 mile; on 3 sheets; size, 27 inches by 60; price 64.

#### PESHAWUR, CANTONMENT, CITY, and ENVIRONS. 1866, '67. Scale, 6 inches to 1 mile; on 4 sheets; size, 40 inches by 58; price 64.

# IX. RAWUL PINDI DIVISION.

Including the Districts of :--1, Gujerat; 2, Jhelum; 3, Rawul Pindi; and 4, Shahpore.

# 1, 4. Gujerat and Shahpoor Districts.

- DISTRICT GOOJRAT, Punjab proper. 1853 to 1855. Scale, 2 miles to 1 inch; size, 33 inches by 41; price 4s.
- DISTRICTS SHAHPOOR and GOOJRAT, Punjab proper. 1853 to 1859. Scale, 4 miles to 1 inch ; size, 32 inches by 50; price 6s.

#### 2, 3. Jhelum and Rawul Pindi Districts.

- The DISTRICTS of JHELUM and RAWAL PINDI with portions of Shahpoor, Leia, and Hazara, forming the Kohistan of the Sind Saugor Doab in the Panjab; surveyed between the years 1851 and 1859, under the superintendence of Lieut.-Colonel Sir Andrew Scott Waugh, Comdt. H. M. Bengal Eng., F.R.S. and F.R.G.S., Hon. Assoc. Geog. Soc. Berlin, and Fellow of Calcutta University, Surveyor-General of India and Superintendent G. T. Survey. By CAPTAIN D. G. ROBINSON, Engineers, F.R.G.S., 1st Assistant Surveyor-General's Department, and the assistants under his orders. Scale, 4 miles to 1 inch; size, 36 inches by 48; price 6s.
- The SAME on the Larger Scale of 1 mile to 1 inch, in 8 parts with separate titles. The parts are called sheets on the titles, but the 8 'sheets' (properly parts) consist of 28 sheets, as follows :--

#### 1.

DISTRICT of RAWUL PINDI, Sheet (Part) No. 1 of the Kohistan of the Sind Saugor Doab in 8 sheets (parts). Scale 1 mile=1 inch. Season, 1853, '54, and '57. Captain D. G. Robinson, Engineers, Surveyor. On 4 sheets ; size of each, 24 inches by 34; price 10s.

#### 2.

DISTRICTS of JHILUM and RAWAL PINDI, surveyed under the instructions of Lieut.-Col. A. Waugh, Engineer, Surveyor-General of India. Sheet (Part) No. 2 of the Districts of Jhilum and Rawal Pindi in 8 sheets (parts). Scale, 1 mile=1 inch. Lieut. D. G. Robinson, Engineers, Surveyor, 1851-54. On 4 sheets; size of each, 24 inches by 34; price 10s.

#### 3.

DISTRICT of JHILAM, Sheet (Part) No. 3 of the Kohistan of the Sind Saugor Doab in 8 sheets (parts). Scale, 1 mile=1 inch. 1851 to 1857. Lieut. D. G. Robinson, Bengal Engineers, Surveyor. On 4 sheets; size of each, 24 inches by 34; price 10s.



4.

DISTRICT of RAWUL PINDI, Sheet (Part) No. 4 of the Kohistan of the Sind Saugor Doab in 8 sheets (parts). Scale, 1 inch=1 mile; 1853 to 1855. Captain D. G. Robinson, Bengal Engineers, Surveyor. On 4 sheets; size of each, 20 inches by 34; price 10s.

5.

DISTRICTS of RAWUL PINDI and JHILAM, Sheet (Part) No. 5 of the Kohistan of the Sind Saugor Doab in 8 sheets (parts). Scale, 1 mile=1 inch. Seasons 1845-5, '55-6, '56-7. Captain D. G. Robinson, Engineers, Surveyor. On 4 sheets; size of each, 24 inches by 34; price 12s.

6.

DISTRICTS of JHILAM and SHAHPOOR. Sheet (Part) No. 6 of the Kohistan of the Sind Saugor Doab in 8 sheets (parts). Scale, 1 mile=1 inch. Seasons 1857-8, '58-9. Captain D. G. Robinson, Engineers, Surveyor. On 4 sheets ; size of each, 28 inches by 34; price 12s.

7.

DISTRICTS of RAWUL-PINDI, JHILAM, and SHAHPOOR, Sheet (Part) No. 7 of the Kohistan of the Sind Saugor Doab in 8 sheets (parts). Scale, 1 mile=1 inch. Seasons 1855-6, '56-7. Captain D. G. Robinson, Engineers, Surveyor. On 2 sheets ; size of each, 24 inches by 34 ; price 6s.

8.

- DISTRICTS of JHILAM, SHAHPOOR, and LEIA, Sheet (Part) No. 8 of the Kohistan of the Sind Saugor Doab in 8 sheets (parts). Scale, ì mile=1 inch. Seasons 1857-8, '58-9. Captain D. G. Robinson, Éngincers, Surveyor. On 2 sheets ; size of each, 28 inches by 34 ; price 6s.
- Plan of CAMPBELLPOOR,\* CANTONMENTS and ENVI-RONS. 1865-6. Scale, 6 inches to 1 mile; size, 29 inches by 28; price 4s.
- Plan of RAWUL PINDEE, CANTONMENTS, TOWN, and ENVIRONS. 1865-6. Scale, 6 inches to 1 mile ; size, 42 inches by 44 ; price 8s.

# X. UMBALLA DIVISION.

Including the Districts of :---1, Loodiana; 2, Simla; 3, Umballa.

#### General Map.

The BRITISH and NATIVE STATES in the CIS-SUTLEJ DIVISION, comprising the Districts of Ferozpoor, † Loodeeana, Umballa, Thanesur, † and Simla, with Puttealuh, 1 Nabhuh, 1 Jeendh, 1 Kotluh, 1 Kulseea, 1 and Fureedkot. 1847 to 1851. Scale, 4 miles to 1 inch ; price 12s.

and Kurnal Districts.

Called Kamalpoor in Indian Atlas 14, and in Robinson's survey.
 Ferospoor District is now in Lahore Division. Thunnesir District is now divided between Umballa

**<sup>†</sup>** Native principalities.

#### 3. Umballa District.

DISTRICT THUNAISUR. Scale, 2 miles to 1 inch; on 2 sheets; size, 38 inches by 54; price 4s. See note, page 37.

CANTONMENTS, CITY, and ENVIRONS of UMBALLA. 1867-8. Scale, 6 inches to 1 mile; on 6 sheets; size 60 inches by 60; price 8s.

# NATIVE PRINCIPALITIES IN THE PUNJAB.

Portions of JAGEERS PUTTEALA, JHEEND, NABA, &c., and of DISTRICTS ROHTUK, DELHI, GOORGAON, and HISSAR. Surveyed by Major H. C. Johnstone, Rev. Surveyor. 1861, '62, '63. Scale, 2 miles to 1 inch; on 4 sheets; size, 44 inches by 64; price 6s. See also Umballa Division.

# V. CASHMERE.

- JAMOO, KASHMIR, and adjacent DISTRICTS, surveyed between the years 1856 and 1860, under the superintendence of Lieut.-Colonel Sir Andrew Scott Waugh, Comdt. H.M. Bengal. Eng., F.R.S. and F.R.G.S., Hon. Assoc. Geog. Soc. Berlin, and Fellow of Calcutta University, Surveyor-General of India, and Superintendent G. T. Survey. By Captain T. G. Montgomerie, Engineers, F.R.G.S., 1st Assistant Great Trigonometrical Survey of India, and the Assistants under his orders. Scale, 4 miles to 1 inch. With an insertion entitled:—Srinagar, or City of Kashmir and Environs; scale, 1 mile to 1 inch; on 4 sheets; size, 56 inches by 48; price 16s.
- Map of KASHMIR, with part of adjacent MOUNTAINS, surveyed on the basis of the Great Trigonometrical Survey of India, under the instruction of Lieut.-Colonel A. S. Waugh, Engineers, F.R.S., F.R.G.S., Surveyor-General of India; by Captain T. G. Montgomerie, Engineers, F.R.G.S., 1st Assistant G. T. Survey of India, and the Assistants under his orders, during 1855, '56, and '57. Scale, 2 miles to 1 inch. With an insertion entitled, Kashmir Route Map; scale, 32 miles to 1 inch; on 4 sheets; size, 50 inches by 50; price 12s.
- DOMINIONS of the MAHARAJAH of KASHMIR, on the basis of the Great Trigonometrical Survey of India. Photozincographed sections of part of the survey of Kashmir, Ladak, and Baltistan, or Little Tibet. Published in the office of the Superintendent Great Trigonometrical Survey of India, pending the completion of the corresponding sheets of the Indian Atlas; Dehra Doon, 1868. Scale, 8 miles to 1 inch; on 15 sheets, including an Index Map, stitched together; size, 20 inches by 40; price 20s.
  - KASHMIR, ROUTE MAP, compiled by Capt. T. G. Montgomerie, 1863-4, with Itineraries and Polymetrical Tables. Scale, 3 miles to 1 inch; size, 27 inches by 30; price 2s.
  - SRINAGAR, or CITY of KASHMIR, and ENVIRONS. Scale, 2 inches to 1 mile; size, 36 inches by 26; price 2s.

# VI. RAJPOOTANA AGENCY.

RAJPOOTANA TOPOGRAPHICAL SURVEY. Scale, 1 mile to 1 inch. Photozincographs of the original drawings. To be completed in 253 sheets; size of each sheet, 24 inches by 36; price 2s. The following are published :---

Nos. 1, 2, 2a, 8, 4, 5, 6, 7, 8, 9, 10, 11, 12, 13, 14, 15, 16, 17, 18, 19, 20, 21, 22, 28, 24, 25, 26, 45, 46, 47.

Index to the sheets of the Rajpootana Topographical Survey. Scale, 32 miles to 1 inch ; size, 27 inches by 20; price 6d.

- **RAJPOOTANA SURVEY**, Degree Sheets. Scale, 4 miles to 1 inch. Photozincographs. To be completed in 40 sheets ; price 1s. each. Sheets 2, 3, and 8 are ready.
- RAJPOOTANA and adjacent COUNTRIES, compiled from various existing materials in the Office of the Surveyor-General of India to 1846. Scale, 8 miles to 1 inch ; on 8 sheets ; size of each, 27 inches by 40 ; price 11. 12s.
- DISTRICT BHURTPOOR. 1855 to 1858. Scale, 4 miles to 1 inch; size, 27 inches by 22; price 2s.
- CANTONMENT of DEOLI, in Rajpootana. 1868. Scale, 5 inches to 1 mile; size, 25 inches by 25; price 2s.
- Plan of the CITY and ENVIRONS of JEYPOOR, in Rajpootana, 1865. Scale, 1,000 feet to 1 inch ; size, 40 inches 30 ; price 4s.
- Plan of the CITY and ENVIRONS of TONK, in Rajpootana. 1868, '69. Scale, 10 inches to 1 mile; on 2 sheets; size, 44 inches by 41; price 4s.

# VII. INDORE AGENCY.

Including the Malwa Native Principalities, Bundelcund, and Rewah.

- Sketch Map of the CENTRAL INDIA (or Indore) AGENCY. Compiled from various materials. 1868. Scale, 16 miles to 1 inch; size, 32 inches by 42; price 3s.
- GWALIOR and CENTRAL INDIA TOPOGRAPHICAL SURVEY. Scale, 1 mile to 1 inch. Photozincographs of the original drawings. To be completed in 101 sheets ; size of each, 24 inches by 36 ; price 2s. The

Scale, 16 miles to 1 inch ; size, 38 inches by 27 ; price 6d.

**GWALIOR and CENTRAL INDIA SURVEY, Degree Sheets.** Scale, 4 miles to 1 inch. Photozincographs. To be completed in  $1\overline{6}$  sheets; price 1s. each.

No. 2, 3, 6 are ready.

Map of the GWALIOR TERRITORY, and adjoining NATIVE STATES in CENTRAL INDIA. Compiled from existing materials in the office of the Surveyor-General of India, 1847. Scale, 8 miles to 1 inch; on 4 sheets; size, 60 inches by 50; price 16s.

DISTRICT JAWUD NEEMUCH. 1854 to 1856. Scale, 4 miles to 1 inch; size, 23 inches by 30; price 2s.

REWAH and BUNDELCUND TOPOGRAPHICAL SURVEY. Scale, 1 mile to 1 inch. Photozincographs of the original drawings. To be completed in 50 sheets; size of each, 24 inches by 36; price 2s. The following are published :--

Nos. 5, 6, 7, 8, 9, 11, 14, 16, 17, 18, 19, 20, 22, 23, 24, 26, 27, 28, 32, 34, 36. Index to the sheets of the Rewah (and Bundelcund) Survey. Scale, 16 miles to 1 inch; size, 17 inches by 23; price 6d.

- **REWAH SURVEY, Half Degree Sheets.** Scale, 4 miles to 1 inch. Photozincographs. To be completed in 17 sheets; price 1s. each. Nos. 7 and 13 are ready.
- Plan of the CITY and CANTONMENTS of NAGODE. 1867-8. Scale, 6 inches to 1 mile; size, 26 inches by 33; price 2s.

# VIII. THE CENTRAL PROVINCES.

Including Five Divisions or Provinces, viz. :--Chutteesghur, Jubbulpore, Nagpore, Nerbudda, Upper Godavery; and Native Principalities.

#### General Maps.

- Map of CENTRAL PROVINCE, to illustrate introductory chapter of Administrative Report, 1862. Scale, 32 miles to 1 inch; size, 24 inches by 27; price 6d.
- Sketch Map of the CENTRAL PROVINCE, showing lines of Railways and Tramways. 1862. Scale, 32 miles to 1 inch; size, 24 inches by 27; price 6d.
- Sketch Map showing RAILWAYS in PROGRESS and TRAM-WAYS proposed in the CENTRAL PROVINCE. 1862. Scale, 36 miles to 1 inch; size, 16 inches by 19; price 6d.
- Skeleton Map of the CENTRAL PROVINCE, indicating Mineral Resources and Position of the Mohtoor Sanatarium with reference to neighbouring Stations. Scale, 32 miles to 1 inch; price 6d.
- SAUGOR and NERBUDDA TERRITORIES. Calcutta, 1861. (Now included in the northern part of the Central Provinces.) Scale, 8 miles to 1 inch; on 2 sheets; size of each, 27 inches by 40; price 8s.
- CENTRAL PROVINCES and VIZAGAPATAM<sup>\*</sup> AGENCY TOPOGRAPHICAL SURVEY. Scale, 1 inch to 1 mile. Photozincographs. To be completed in sheets; size of each, 24 inches by 36; price 2s. each. Sheets 1, 2, 3, 5, 6.
- CENTRAL PROVINCES, with adjoining British and Native States. 1865. Scale, 16 miles to 1 inch; on 4 sheets; size, 44 inches by 54; price 6s.

# I. CHUTTEESGURH PROVINCE.

Including the Districts of-1, Belaspore ; 2, Raepore ; 3, Sumbulpore.

## 2. Raepore District.

CIVIL STATION of RAEPORE, including Cantonments. 1867-8. Scale, 16 inches to 1 mile; on 4 sheets; size, 40 inches by 54; price 6s.

\* Properly Jeypoor.

### II. JUBBULPORE PROVINCE.

Including the Districts of-1, Dumoh; 2, Jubbulpore; 3, Mundlah; 4, Saugor; 5, Seonee.

#### 1. Dumoh District.

DISTRICT DUMOH. 1863 to 1866. Scale, 4 miles to 1 inch; size, 38 inches by 27; price 2s.

2. Jubbulpore District.

DISTRICT JUBBULPOOR. 1854 to 1862. Scale, 4 miles to 1 inch; size, 27 inches by 32; price 4s.

PERGUNNAH or MAIN CIRCUIT Maps of DISTRICT JUBBULPOOR. 1854 to 1862. Scale, 1 mile to 1 inch. Nos. 1 to 25; on 15 sheets, including a General Map of the District on a scale of 4 miles to 1 inch; price 31. 8s.

No. 1. Purgunnahs Punagur and Gosulpoor. No. 2. Purgunnah Sehora. Gurha Jubbulpoor. No. 3. 33 Nos. 3, 4. Singoreghur-Kutungee. Nos. 3, 4. "Singoreghur-Kutungee. Nos. 5, 6, 7, 12. Purgunnah Bilheree Sleemanabad, Eastern Portion. Nos. 8, 9, 10, 11. """", Western Portion. Western Portion. Koombee. Nos, 13, 14, 15. ,, Nos. 16, 17. Gosulpoor. No. 17. Purgunnahs Punaghur and Soonpoor, part of. No. 17A. Purgunnah Patun Matunpoor. Soonpoor, part of. No. 18. Nos. 19, 20, 21. Purgunnahs Burgee and Soonpoor. Nos. 22. Purgunnah Singoregurh Kuttungee, portion of. Nos. 23, 24, 25. Purgunnah, Koombhee.

TEHSEEL BIJERAGOGURH, District Jubbulpoor. 1866-7. Scale, 4 miles to 1 inch; size, 13 inches by 20; price 1s.

### 3. Mundlah District.

Map of SOHAGPOOR\* and RAMGURH,<sup>†</sup> Districts of the Province of Gundwana, within the jurisdiction of the Commissioner of the Saugor and Nerbuddah Territories. Surveyed under instructions from the Sudder Board of Revenue, North West Provinces, by Captain Robert Wroughton, 69th Regiment, B.N.I. and Revenue Surveyor, 1842. Scale, 4 miles to 1 inch; size, 28 inches by 40; price 8s.

# 4. Saugor District.

**DISTRICT SAUGOR.** 1854 to 1864. Scale, 4 miles to 1 inch; size, 31 inches by 27; price 28.

MILITARY CANTONMENTS, CIVIL STATION, CITY and SUBURBS of SAUGOR. 1865-6. Scale, 6 inches to 1 mile: on 2 sheets; size, complete, 39 inches by 39; price 6s.

#### 5. Seonee District.

Sketch Map of the DISTRICT OF SEONEE and Part of MANDLA, SAUGOR, and NURBUDDA TERRITORIES. Compiled from various materials in the Office of the Surveyor-General for India. Calcutta, 20th February, 1841. Scale, 4 miles to 1 inch; size, 30 inches by 37; price 4s.

\* Now in Rewah?

i

† Now in Mundlah District.



## III. NAGPORE PROVINCE.

Including the Districts of-1, Balaghat; 2, Bundara; 3, Chanda; 4, Nagpore; 5, Wurdah.

4. Nagpore District. 5. Wurdah District.

DISTRICT NAGPORE. 1858 to 1860. Scale, 4 miles to 1 inch; size, 27 inches by 35; price 2s.

DISTRICTS NAGPOOR and WURDAH. 1858 to '60. Scale, 2 miles to 1 inch; on 4 sheets; size, 56 inches by 62; price 10s.

Plan of KAMPTEE CANTONMENT, surveyed by the 4th Division Central Provinces Survey, 1865, under the superintendence of Captain J. Macdonald, Bengal Staff Corps. Scale, 3 inches to 1 mile; size, 32 inches by 42; price 4s.

## IV. NERBUDDA PROVINCE.

Including the Districts of-1, Baitool; 2, Chindwarra; 3, Hoshungabad; 4, Nemaur; 5, Nursingpoor.

3. Hoshungabad District.

HOSHUNGABAD DISTRICT. 1862-67. Scale, 4 miles to 1 inch; on 2 sheets; size, 42 inches by 56; price 5s.

5. Nursingpoor District.

DISTRICT NURSINGHPOOR. 1862-3. Scale 4 miles to 1 inch; size, 22 inches by 82; price 2s.

# **V. UPPER GODAVERY DISTRICT.**

Map of the DISTRICTS of GODAVERY, BUSTAR, and KALAHUNDY. 1862. Scale, 12 miles to 1 inch; size, 18 inches by 24; price 6d.

Showing the teak and saul forests. Bustar and Kalahundy (or Kharonde) are native Principalities ; see next.

# NATIVE PRINCIPALITIES IN THE CENTRAL PROVINCES.

Map of PARTS of the JEYPOOR and BUSTAR Territories. Season 1862, '63. By Captain J. P. Basevi, R. E., 1st Assistant Great Trig. Survey. Scale, 8 miles to 1 inch; size, 21 inches by 27; price 3s.

# IX. BERAR or HYDRABAD ASSIGNED DISTRICTS.

Including two Provinces or Divisions, viz .-- West Berar and East Berar.

### I. WEST BERAR PROVINCE.

Including the three Districts of-1, Akola; 2, Booldanah; 3, Bassim.

- Map of the NURNULLA CIRCAR,\* exclusive of a Portion of the NORTH FRONTIER. Surveyed under the superintendence of Major H Morland, Assistant Surveyor-General in the years 1844, '45, '46. Scale, 1 mile to 1 inch : on 8 sheets; size, 100 inches by 68; price 16s.
- Map of BASSIM CIRCAR, + completed under the superintendence of Capt. H. Morland in the year 1846. Scale, 1 mile to 1 inch; on 12 sheets; size of each, 22 inches by 30; price 16s.
- Map of the MAIKER CIRCAR, t executed under the superintendence of Mr. A. Chamarett, Sub-Assistant Surveyor, in the years 1843 and 1846. Scale, 1 mile to 1 inch ; on 6 sheets ; size, 72 inches by 58 ; price 16s.

# II. EAST BERAR.

Including the three Districts of-1, Ellichpoor; 2, Oomrawuttee; 3, Woon or Yotmal.

Map of the GAWILGHUR CIRCAR, § exclusive of a Portion of the NORTH FRONTIER. Surveyed under the superintendence of Majors H. Morland and J. R. Brown, Assistants Surveyor-General, in the years 1845, '46, '49, and '50. Scale 1 mile to 1 inch; on 9 sheets; size, 102 inches by 90; price 16s.

# X. JEYPORE AGENCY.

Map of parts of JEYPOOR and BUSTAR Territories. See Central Provinces.

CENTRAL PROVINCES and VIZAGATAM (? Jeypore) AGENCY TOPOGRAPHICAL SURVEY. See Central Provinces.

# XI. HYDRABAD.

The Nisam's Government. The actual divisions have not been distinctly made known yet.

Map of the BAYTHULWADDY CIRCAR, surveyed in the years 1843 and 1844. Scale, 1 mile to 1 inch; size, 36 inches by 43; price 8s.

Map of the DOWLUTABAD CIRCAR, executed under the superintendence of Major H. Morland, in the year 1847. Scale, 1 mile to 1 inch; on 12 sheets; size of each, 30 inches by 22; price 16s.

- Now divided between Akola and Booldanah.
   Now divided between Berar and Hydrabad.

Now divided between Bassim in Berar and Hydrabad.

Or Aurungabad.

Now divided between Oomrawuttee and Ellichpoor.

44 BENGAL PRESIDENCY.-XI. HYDRABAD.-XIII. BRITISH BURMAH.

- Map of the JAULNAH CIRCAR, executed under the superintendence of Capt. H. Morland, in the years 1842 and 1843. Scale, 1 mile to 1 inch : on 9 sheets ; size, 80 inches by 80; price 16s.
- Map of the KOWLASS CIRCAR, surveyed in the year 1832, under the superintendence of Lieut. S. C. Macpherson. Scale 1 mile to 1 inch : on 4 sheets; size of each, 27 inches by 35; price 12s.
- Map of the KULLIANNEE CIRCAR, surveyed in the year 1833. H. Du Verney, Lieut. and Surveyor, Sup. Hyd. Survey. Scale, 1 mile to 1 inch : size, 38 inches by 32; price 8s.
- Map of the NULDROOG CIRCAR, surveyed A.D. 1833. H. Du Verney, Lieut. and Surveyor, Sup. Hyd. Survey. Scale, 1 mile to 1 inch : on 4 sheets; size, 75 inches by 60; price 12s.
- Map of the PATREE CIRCAR, executed under the superintendence of Capt. H. Morland, in the years 1841 and 1842. Scale, 1 mile to 1 inch: on 4 sheets; size of each, 29 inches by 35; price 14s.
- Map of the PURRAINDA CIRCAR, executed under the superintendence of Lieut. H. Du Verney, in the year 1835. Scale, 1 mile to 1 inch : on 4 sheets; size of each, 36 inches by 30; price 16s. \*\* The Purrainda Circar includes the Punch Mahall of the Collectorate of
  - Sholapoor in Bombay Presidency.
- Map of the PYTON CIRCAR, executed under the superintendence of Captain H. Morland, in the years 1842 and 1843. Scale, 1 mile to 1 inch ; size, 29 inches by 34; price 6s.

# XIII. BRITISH BURMAH.

Including three Provinces, viz.-Aracan, Pegu, Tenasserim.

## General Map.

This New Map of BURMA and REGIONS ADJACENT is inscribed to Sir Roderick I. Murchison, P.R.G.S., &c. &c., by H. Yule, Capt. Beng. Eng., London, 1857. Scale, 82 miles to 1 inch ; size, 36 inches by 26 ; price 4s.

## I. ARACAN PROVINCE.

Including the three Districts of-1, Akyab; 2, Ramree; 3, Sandoway.

Akyab District.

DISTRICT AKYAB, 1853 to 1861, British Burmah Revenue Survey. Scale, 4 miles to 1 inch ; size, 54 inches by 38 ; price 6s.

#### II. PEGU PROVINCE.

Including the five Districts of-1, Bassein ; 2, Myang Oung ; 8, Prome ; 4, Rangoon ; 5, Thonghoo.

#### General Maps.

PROVINCE of PEGU, compiled by Lieut. E. C. S. Williams, Engineers, and Officers of the Pegu Survey Department, from all available information. December 1855. Scale 8 miles to 1 inch; size, 38 inches by 45; price 8s.

#### MADRAS PRESIDENCY.

BRITISH BURMAH, PEGU DIVISION. Topographical Map in 4 sheets, by Ferdinand FitzRoy, 2nd Capt. Royal Artillery. April 1862. Scale, 4 miles to 1 inch; size of each sheet, 29 inches by 40; price 8s.

# III. TENASSERIM PROVINCE.

Including the Districts of-1, Amherst; 2, Mergui; 3, Shwaygeen; 4, Tavoy.

#### General Maps.

- Map of TENASSERIM, compiled by Arthur H. Bagge, Lieut. Royal Engineers, Her Britannic Majesty's Commissioner for the Settlement of the Boundary between the Kingdom of Siam and the British Province of Tenasserim. In 6 sheets. Scale, 4 miles to 1 inch; size of each sheet, 30 inches by 45; price 12s.
- Map of TENASSERIM and the adjacent PROVINCES of the KINGDOM of SIAM, compiled by Lieut. A. H. Bagge, Royal Engineers, Her Britannic Majesty's Commissioner for the Siam and Tenasserim Boundary Settlement. To illustrate the final report. Scale, 8 miles to 1 inch; on 4 sheets; size of each, 22 inches by 33; price 8s.

# Shwaygeen District.

Plan of MARTABAN PROVINCE (now Shwaygeen District) from MARTABAN to SHWAYGHEEN, compiled by Mr. A. Hobday from his own Survey and that of S. B. Hellard, Lieut. I.N., February to May 1853. Scale, 4 miles to 1 inch; size, 27 inches by 23; price 2s.

# MADRAS PRESIDENCY.

Including five Provinces or Divisions, subdivided into Twenty Districts.

#### General Map.

Map of the PENINSULA of INDIA, comprising the whole of the Madras Presidency, and portions of the adjacent territories of Bengal and Bombay, derived from the latest surveys and other information collected by Lieut.-Colonel F. H. Scott, Quartermaster-General of the Madras Army, and corresponding in all its details with the Road Book compiled by that officer. Madras, 1863. Second edition. Scale, 24 miles to 1 inch; on 2 sheets; size of each, 27 inches by 40; price 8s.

See also the Indian Atlas.

# Ganjam; and the frontiers of Cuttack and Jyepore, in Bengal Presidency.

GANJAM and ORISSA TOPOGRAPHICAL SURVEY. Scale, 1 mile to 1 inch. Photozincographs of the original drawings. Size of each sheet, 24 inches by 36; price 2s. each. The following are published :-Surveys executed in 1865-6 :--Sheets 1, 2, 3, 4, 5, 6, 7, 8. " in 1866-7 :--Sheets 1, 2, 3, 6.

#### BOMBAY PRESIDENCY.

Malabar and Coimbatore Districts.

- Map of the NEILGHERRIES, KOONDAHS, and WYNAAD, to illustrate the progress of Chinchona cultivation up to July 1866, by Clements R. Markham. Scale, 2 miles to 1 inch; size, 36 inches by 52; price 6s.
- Map of the KOONDAH MOUNTAINS, Coimbatore District, surveyed under the superintendence of the late Lieut.-Colonel J. Ouchterlony, Royal Engineers, in the year 1851 and 1852. Scale, 1,000 feet to 1 inch; on 16 sheets; size of each, 22 inches by 27; price 80s.

Tinnevelly District.

Pearl Banks off TUTICORIN and TRICHENDOOR. Scale, 14 miles to 1 inch; size 18 inches by 28; price 1s.

# **BOMBAY PRESIDENCY.**

Including three Provinces or Divisions, viz.; the Northern Division, the Southern Division, and Sinde; also several Native Principalities.

General Map.

ROUTE MAP of the BOMBAY PRESIDENCY, surveyed and collected by the Quartermaster-General's Department, Bombay Army. Bombay, 22nd September 1857. With a polymetrical table, showing the distances between the civil and military stations throughout India. Scale, 20 miles to 1 inch; on 3 sheets; size of each, 20 inches by 36; price 6s.

# I. NORTHERN DIVISION.

Including the Collectorates (or Districts) of-1, Ahmedabad; 2, Candeish; 3, Kaira; 4, Surat with Broach Sub-Collectorate; 5, Tannah, with Colaba and Matheram.

1. Ahmedabad Collectorate.

Map of the AHMEDABAD COLLECTORATE. Compiled from maps in the Chief Engineer's Office, and from information furnished by the Collector. 1857. Scale, 4 miles to 1 inch; on 4 sheets; size 44 inches by 38; price, coloured 5s.

## 2. Candeish Collectorate.

Map of KHANDEISH. According to a survey completed in the years 1821 and 1822 renders the direction of Major Briggs with corrections up to the latest period. With further corrections from a map by Lieut. Graham, Commanding Bheel Corps. 1857. Scale, 4 miles to 1 inch; on 9 small sheets; size 32 inches by 50; price, coloured 7s.

#### 3. Kaira Collectorate.

Map of KAIRA COLLECTORATE, reduced from the Revenue and Topographical Surveys of Goojerat. 1857. Scale, 2 miles to 1 inch; on 4 sheets; size 40 inches by 88; price, coloured 5s.

#### 4. Surat Collectorate.

Map of the SURAT COLLECTORATE. 1860. Scale, 4 miles to 1 inch; size 23 inches by 20; price, coloured 5s.

46

#### BOMBAY PRESIDENCY.

# Broach Sub-Collectorate.

A Plan of the BAROCHE COLLECTORATE, comprising six purgunnahs. According to the Revenue Survey executed under the superintendence of Monier Williams, Major, late Surveyor General, Bombay. 1860. Scale, 2 miles to 1 inch; size 34 inches by 23; price, coloured 5s.

## 5. Tannah Collectorate.

- Map of the TANNAH COLLECTORATE. 1869. Scale, 4 miles to 1 inch; on 3 sheets; size 48 inches by 26; price, coloured 6s.
- Map of the ISLAND of BOMBAY, completed to 1866. Scale, 600 feet to 1 inch; on 8 sheets; size of each, 28 inches by 20; price, coloured 16s.
- Map of the FORT of BOMBAY, completed to 1855. Scale, 200 feet to 1 inch; size, 30 inches by 51; price 6s.

Map of the NATIVE TOWN of BOMBAY, completed to 1855. Scale, 300 feet to 1 inch; size, 36 inches by 42; price 8s.

# NATIVE PRINCIPALITIES, NORTHERN DIVISION OF BOMBAY PRESIDENCY.

## Kattywar Agency.

Map of the PROVINCE of KATTIAWAR. 1869. Scale, 4 miles to 1 inch; on 4 sheets; size 4 feet by 5; price 12s.

#### Peint.

Map of the PENTH STATE, showing the adjacent Territories. 1856. Scale, 4 miles to 1 inch; size 16 inches by 18; price, coloured 2s.

# Revoa Caunta Agency.

Map of the RAJPEEPLA DISTRICT, MANDWEE ZILLAH, and the Territories of H. H. the Guicowar between the NURBUDDA and TAPTEE RIVERS. Surveyed by Lieut. J. J. Pollexfen, Assistant Quartermaster-General, N. D. A., and the draughtsmen and guides of the Department Northern D. Army. 1863. Scale, 1 mile to 1 inch; on 12 sheets; size 56 inches by 84; price, coloured 8s.

# II. SOUTHERN DIVISION.

Including the Collectorates (or Districts) of—1, Ahmednuggur ; 2, Belgaum ; 3, Dharwar ; 4, Poona with Sholapoor Sub-Collectorate ; 5, Kulladgee ; 6, Ruinagherry ; 7, Sattara with Mahableshwar Sub-Collectorate ; 8, Canara.

# 1. Ahmednuggur Collectorate.

Map of the AHMEDNUGGUR COLLECTORATE. 1855. Scale, 4 miles to 1 inch; on 4 sheets; size 44 inches by 40; price, coloured 6s.

# 2. Belgaum Collectorate.

Map of the BELGAUM COLLECTORATE. 1857. Scale, 4 miles to 1 inch; on 4 sheets; size 37 inches by 42; price, coloured 7s.

#### 3. Dharwar Collectorate.

Map of the DHARWAR COLLECTORATE. 1860. Scale. 4 miles to 1 inch; size 31 inches by 23; price, coloured 5s.

#### 4. Poona Collectorate.

Map of the POONA COLLECTORATE, copied from the compiled maps Nos. 323 and 325 by the Deputy Surveyor-General. 1858. Scale, 4 miles to 1 inch ; size 28 inches by 34 ; price, coloured 6s.

Plan of the CITY of POONAH, by Lieut. Stainforth, Bombay Engineers. Poona, August 1851. Scale, 300 feet to 1 inch ; size, 52 inches by 40; price 10s.

Map of the POONA and KIRKEE CANTONMENTS. 1865. Scale, 2 furlongs to 1 inch; size 34 inches by 28; price, coloured 4s.

#### 4a. Sholapoor Sub-Collectorate.

Map of the SHOLAPOOR COLLECTORATE. 1868. Scale, 4 miles to 1 inch ; on 2 sheets ; size 46 inches by 28 ; price, coloured 8s.

6. Rutnagherry Collectorate.

Map of the RUTNAGERI COLLECTORATE. 1857. Scale, 4 miles to 1 inch; on 3 sheets; size 50 inches by 25; price, coloured 6s.

#### 7. Sattara Collectorate.

1869. Map of the SATARA COLLECTORATE. Scale, 4 miles to 1 inch; on 4 sheets; size 36 inches by 42; price 8s.

Map of the HILL RANGES in the vicinity of MAHABLESH-WAR. Bombay, 1866. Scale, 200 yards to 1 inch ; in 8 sheets (parts), viz. :-Sheet 1, size 3 feet by 7 feet ; price 14s.

	2		9			÷1		, <b>F</b>	11.62
<b>99</b>		"	o	>>		71		"	11s. 6d.
"	8	,,	8	"	×	6	"	"	10s.
,,	4	,,	8	"	×		*	,,	7s.
,,	5	,,,	8			61		12	10s.
"	6		8		×	5	"	,,	78.
"	7	~	8	~	×	7	"	"	11s.
	8		Ř	"	×	6 <del>]</del>	" "	•••	8s. 6d.
37	-								
9	nilaa	40	1.4	mah		~~ `		ahaa k	19

Index Map. Scale, 2 miles to 1 inch ; size 14 inches by 18 ; price 2s. 6d.

Map of the HILL RANGES in the vicinity of MANDURDEO. Bombay, 1865. Scale, 220 yards to 1 inch; on 2 sheets or parts, viz.,-Sheet 1, size 3 feet by 7 feet; price 10s.

Index Map. Scale, 2 miles to 1 inch; size 10 inches by 14; price 1s.



# III. SINDE.

Including the Collectorates (or Districts) of; 1, Hydrabad; 2, Kurrachee; 3, Shikarpoor; and the Native Principality of Khyrpoor.

#### General Map.

Map of SCINDE, surveyed and collected by the Quartermaster-General's Department, Bombay Army. Scale, 8 miles to 1 inch: on 4 sheets; size, 63 inches by 53; price 8s.

SINDH REVENUE SURVEY. Scale, 1 inch to 1 mile; to be completed in 102 sheets; size of each about 27 inches by 34; price 3s. each.

The following are published :----

Sheets 1, 2, 3, 4, 5, 6, 7, 8, 9, 10, 11, 12, 13, 14, 15, 16, 17, 18, 19, 24, 25, 26, 39, 69.

Index to sheet maps of the Province of Sindh. On the scales of 1 mile to 1 inch and 4 miles to 1 inch. Scale of the Index, 16 miles to 1 inch; size, 27 inches by 23; price 6d.

## 1. Hydrabad Collectorate.

DISTRICT NOWSHERA, Hydrabad Collectorate, Sindh. 1860 to 1863. Scale, 4 miles to 1 inch; size, 32 inches by 24; price 4s.

#### 3. Shikarpoor Collectorate.

- DISTRICTS JACOBABAD, SHIKARPOOR, ROHREE, LARKHANA, and MEHUR, comprising the Shikarpoor Collectorate, Upper Sindh. 1856 to 1862. Scale, 4 miles to 1 inch; size, 40 inches by 52; price 8s. Also a new edition, August 1869.
- TOWN and CANTONMENT of JACOBABAD. 1858-9. Scale, 10 chains to 1 inch; size, 26 inches by 33; price 2s.

Khyrpoor.

The KHYRPOOR TERRITORY of H. H. Meer Ali Moorad. 1860-1. Scale, 4 miles to 1 inch; size, 36 inches by 38; price 4s.

# WESTERN ASIA.

Sketch Map showing the ROUTES between CONSTANTI-NOPLE and INDIA. 1867. Also the Telegraphic Lines and Frontier Telegraph Stations. Scale, about  $\frac{2}{3}$  inch to 1 degree; size, 15 inches by 22; price, 1s.

### Turkestan.

TURKESTAN with the adjoining portions of the BRITISH and RUSSIAN TERRITORIES. Mapped on the basis of the surveys made by British and Russian Officers up to 1867. Compiled and photozincographed under the orders of Lieut.-Colonel J. T. Walker, R.E., F.R.S., &c., Superintendent of the Great Trigonometrical Survey of India, at his office in the Dehra Doon, October, 1867. The Russian boundary and military districts are taken from a map by A. Ilyin, St. Petersburgh, received in August 1868. Scale, about 32 miles to 1 inch: on 4 sheets; size of each, 28 inches by 42; price 16s.

(5968.)

D

#### WESTERN ASIA.

CENTRAL ASIA. Mapped on the basis of the most recent surveys that have been made by British and Russian Officers. Compiled under the superintendence of Lieut.-Col. J. T. Walker, R.E., F.R.S., &c., Superintendent of the Great Trigonometrical Survey of India, by W. H. Scott, Civil Assistant and Chief Draughtsman G. T. Survey, 1866. Scale, 50 miles to 1 inch; size, 30 inches by 42; price 8s.

### Turkish Empire.

- VESTIGES of ASSYRIA, SHEET 1sT, an Ichnographic Sketch of the Remains of Ancient Nineveh, with the enceinte of the modern Mosul, the Source of Arab MSS. and the MEXIIIAA of the Anabasis. Constructed from Trigonometrical Survey in the spring of 1852 at the command of the Government of India, by Felix Jones, Commander Indian Navy, and Surveyor in Mesopotamia, aided in the field operations by J. M. Hyslop, Esq., M.D., Medical Staff Bombay Army. Engraved by J. & C. Walker. Dedicated to Lieut.-Colonel Rawlinson, C.B., now Major-General Sir Henry Rawlinson. Scale, 1,000 feet to 1 inch; size, 50 inches by 30; price 6s.
- VESTIGES of ASSYRIA, SHEET 2ND, showing the positions and plan of the ancient cities of Nimrud and Selamiyeh, the former identical with

Aapıssa of Xenophon, perhaps the "Calah" of Genesis and the

of the Cuneiform inscriptions, from Trigonometrical Survey made in the spring of 1852 at the command of the Government of India, by Felix Jones, Commander Indian Navy, and Surveyor in Mesopotamia, aided in the field operations by J. M. Hyslop, Esq., M.D., Medical Staff Bombay Army. Dedicated to Austen Henry Layard, Esq., &c. &c. &c. Scale, 1,000 feet to 1 inch; size, 50 inches by 30; price, 6s.

As an Accompaniment to the 1st and 2nd Sheets of the-

- VESTIGES of ASSYRIA, SHEET 3RD, being a Map of the country included in the angle formed by the River Tigris and the Upper Zab, showing the disposition of the various ancient sites in the vicinity of Nineveh. From Trigonometrical Survey made by order of the Government of India in the spring of 1852, by Felix Jones, Commander India Navy, and Surveyor in Mesopotamia, aided in the field operations by J. W. Hyslop, Esq., M.D., Medical Staff Bombay Army. Dedicated to the Right Hon. Viscount Stratford de Redcliffe. Scale, 1,000 feet to 1 inch; size, 50 inches by 30; price 6s.
- VESTIGES of ASSYRIA, SHEET 4TH, descriptive of the remains of one of the principal cities of that region bearing the modern name of Kaleh Sherkat. Surveyed by Commander Felix Jones, Indian Navy, by order of the Government of India. Now identified with Ir Ashur of the inscriptions, with "Ellasar" and "Resen" of Genesis, with "Tel Assar," of the Targums, and with the Tehary of Stephen of Byzantium, by Colonel Rawlinson, C.B., &c. Scale, 250 feet to 1 inch; size, 40 inches by 27; price 6s.

To His Highness Omar Pasha, G.C.B., Generalissimo of the Ottoman Armies, and Governor-General of Turkish Arabia, this—

- PLAN of the supposed RUINS of BABYLON, by William Beaumont Selby, Commander Indian Navy, and Surveyor in Mesopotamia, assisted by Lieut. W. Collingwood, Indian Navy, is with . . . dedicated. Scale, 800 yards to 1 inch; size, 27 inches by 40; price 4s.
- TRIGONOMETRICAL SURVEY of a part of MESOPOTA-MIA, from Hillah to the ruins of Niffer, with the rivers Euphrates and Tigris. By Lieut. W. Collingwood, Her Majesty's Indian Navy, Surveyor in Mesopotamia in the autumn of 1861 and in the spring of 1862. Scale, 4,000 yards to 1 inch; size, 42 inches by 30; price 4s.



- TRIGONOMETRICAL SURVEY of a part of MESOPOTA-MIA, from Sheriat el Beytha to Tel Ibrahim, with the rivers Euphrates and Tigris. By Commander W. B. Selby and Lieut. J. B. Bewsher, Her Majesty's late Indian Navy, successively Surveyors in Mesopotamia, 1862 to 1865. Scale, 4,000 yards to 1 inch; size, 30 inches by 20; price 4s.
- TRIGONOMETRICAL SURVEY of a part of MESOPOTA-MIA, including the Bahr el Nejf and the channels connecting it with the Euphrates; also the towns of Massoud, Kerbela, and Meshed Ali; with the Ruins of Kufa and Birs Nimrud. Scale, 4,000 yards to 1 inch. (In preparation.)

# Persian Gulf.

Reduced Copy of Chart of the GULF of PERSIA. Constructed from the Trigonometrical Surveys made by order of the Honourable the Court of Directors of the United English East India Company \* \* by George Barnes Brucks, Commander H. C. Marine. 1830. Scale, 30 miles to 1 inch; size, 20 inches by 26; price, coloured, 2s. 6d.

#### Arabia.

- Map of ARABIA, compiled from all the most recent authorities by order of the Court of Directors of the East India Company. By John Walker. Scale, 36 miles to 1 inch : on 2 sheets ; size, 40 inches by 54 ; price 12s.
- Map of MARITIME ARABIA with the opposite Coasts of Africa and Persia. Reduced in the Quartermaster-General's Office, from an original map by Colonel T. Dickinson, Chief Engineer. 1843-56. Scale, 65 miles to 1 inch; size, 24 inches by 37; price, coloured, 4s. 6d.
- Plan of ADEN on the Coast of YEMEN, a Province of Arabia Felix. Quartermaster-General's Office, Poona, 1865. Scale, 6 inches to 1 mile; size 25 inches by 39; price, coloured, 6s.

# CENTRAL ASIA.

# Chinese Empire—Tibet.

- ROUTE SURVEY from BRITISH INDIA into GREAT TIBET, through the Lhasa territories and along the upper course of the Brahmaputra river, or Nari-chu-Sangpo. Made by Pundit , and compiled from the original materials by Captain T. G. Montgomerie, R.E., F.R.G.S., Great Trig. Survey of India. Scale, 16 miles to 1 inch; on 2 sheets; size, 24 inches by 50; price 4s.
- UPPER BASINS of the INDUS and SUTLEJ RIVERS, with the Sources of the Brahmaputra and Kurnali Rivers. From the Route Surveys made by the Pundit Explorers. Compiled from the original materials by Captain T. G. Montgomerie, R.E., F.R.G.S., Great Trig. Survey of India, 1868. Scale, 16 miles to 1 inch; size, 12 inches by 23; price 1s.

## STRAITS SETTLEMENTS.

Map of PRINCE of WALES' ISLAND or PULO PENANG and PROVINCE WELLESLEY. Surveyed under the auspices of the Honourable Colonel W. J. Butterworth, C.B., Governor, &c., including a careful survey of the South Channel made in 1853, by J. Moniot, Government Surveyor. Scale, 1 mile to 1 inch; size, 35 inches by 30; price 4s.

#### GEOLOGICAL SURVEY OF INDIA.

# THE PUBLICATIONS OF THE GEOLOGICAL SURVEY OF INDIA.

# MEMOIRS OF THE GEOLOGICAL SURVEY OF INDIA.

# Vol. I.

Contents.—On the Coal and Iron of Cuttack.—Structure and Relations of the Talcheer Coal-field.—Gold deposits in Upper Assam.—Gold and Gold-dust from Shue-Gween.—Geology of the Khasi Hills.—The Nilghiri Hills.—Geology of Bancoorah, Midnapore, and Orissa.—Laterite of Orissa.—Fossil Teeth of Ceratodus. Roy. 8vo., pp. 309, Plates, Maps, &c., cloth lettered. Price 15s.

#### VOL. II.

Contents.—On the Vindhyan Rocks and their Associates in Bundelkund.—Geological Structure of the Central Portion of the Nerbudda District.—Tertiary and Alluvial deposits of the Nerbudda Valley.—Geological relations and probable Geological age of the several systems of rocks in Central India and Bengal. Roy. 8vo., pp. 341, Plates, large Geological Maps, &c., cloth lettered. Price 20s.

#### VOL. III.

Contents.—On the Raniganj Coal-field.—Additional remarks on the Geological age of Indian rock-systems.—Indian Mineral Statistics : Coal.—On the Southern portions of the Himalayan ranges. Roy. 8vo., pp. 338, large Maps, Plates, &c., cloth lettered. *Price* 18s.

# VOL. IV.

Contents.—On the Cretaceous Rocks of South Arcot and Trichinopoly Districts, Madras.—On the Structure of the Districts of Trichinopoly, Salem, &c.—On the Coal of Assam, &c. Roy. 8vo., pp. 450, large Maps, Plates, &c., cloth lettered. Price 16s.

#### VOL. V.

Contents-Sections across N. W. Himalaya, from Sutlej to Indus.-On the Gypsum of Spiti.-On the Geology of Bombay.-On the Jherria Coal-field.-On Western Tibet. Roy. 8vo., pp. 354, Maps, Plates, &c., cloth lettered. Price 18s.

#### VOL. VI.

- Contents.—Part 1. On the neighbourhood of Lynyan and Runneekote in Sind. On the Geology of a portion of Cutch. Part 2. The Bokaro Coal-field. The Ramgurh Coal-field. The traps of Western and Central India. Part 3. The Taptee and Lower Nerbudda valleys.—Frog beds in Bombay.—Osteological notes.—On Oxyglossus pusillus. Roy. 8vo., pp. 395, Maps, Plates, &c, with Records of Geological Survey for 1868, pp. 76, cloth lettered. Price 18s. The three Parts of this volume are sold separately:—Part 1, price 3s.; Part 2, price 5s.; Part 3, price 10s.
- PALÆONTOLOGIA INDICA, being figures and descriptions of the Organic Remains procured during the progress of the Geological Survey of India. Roy. 4to.

#### SERIES I.

The Fossil Cephalopoda of the Cretaceous Rocks of Southern India (Belemnitidæ nautilidæ), 25 Plates with letter-press. *Price* 15s. SERIES II.

The Fossil Flora of the Rájmahal Series. Six parts have been published. Price 4s. each part.

SERIES III.

The Fossil Cephalopoda of the Cretaceous Rocks of Southern India (Ammonitidæ). Thirteen parts, containing 71 Plates, Index, &c. Price 4s. each part.

SERIES I. & III. or the complete Series of the Cephalopoda, bound together. Price 31. 3s.

# SERIES IV.

Part 1. The vertebrate fossils from the Panchet Rocks by Prof. T. H. Huxley. Price 4s.

# SERIES V.

The Gastropoda of the Cretaceous Rocks of Southern India, complete, half bound, lettered, pp. xiii., 502, 28 plates. *Price 21.* Only a limited number of copies are printed.

# RECORDS OF THE GEOLOGICAL SURVEY OF INDIA. Vol. 1, 1868, price 3s. Vol. 2, 1869, price 4s.

# Vol. I. (1868.)

Contents.—Annual report for 1867.—The Coal of the Tawa, Baitool, Central Provinces. —On Coal in the Garrow Hills.—On Copper in Bundelcund.—On Troilite.—On the Coal of Chanda.—On Coal near Nagpur.—Geological notes on Surat.—On Cretaceous Cephalopoda.—Lead in Raepore, Central Provinces.—Coal in the Eastern Hemisphere. —Meteorites.—On Cretaceous Gastropoda.—Geological notes from Poona to Nagpur. —On the Agate Flake found on the Upper Gadavery.—The boundary of the Vindhyan system in Rajpootana.—Meteorites.

# Vol. II. (1869.)

Contents.—The Poorna Valley.—The Kuddapah and Kurnool formations.—The Shillong plateau.—Gold in Singbhum.—Well-sinking at Hazareebagh.—Meteorites.—Annual report for 1868.—On Panshura tecta.—Metamorphic rocks of Bengal.—Geology of Kutch.—The Nicobar Islands.—On Silicified wood in Eastern Prome.—Mineral statistics of Kumaon.—Chanda Coal-field.—Lead in Raipur, Central Provinces.

The Records are issued in the months of February, May, August, and November; and they are sent from Calcutta to subscribers in the United Kingdom by post on prepayment of 5s. per annum, which includes postage. Subscriptions are

received by the Superintendent of the Geological Survey of India, Hastings Street, Calcutta.

#### GENERAL INDEX.

# ALPHABETICAL INDEX.

Abbottabad, town : 12, 35. Aden, seaport; 51. Agra ; 12. Agrore, see Ugrore ; 35. Ahmedabad, collectorate ; 46. Ahmednuggur, collectorate; 47. Ajmere, district; 30. Akbershahee, pergunnah; 17. Akola, district ; 43. Akyab, district; 44. Alapsing, pergunnah; 21. Alinuggur, pergunnah; 17. Aliwal, battle of ; 31. Allahabad, province; 29. -, district ; 29. -, city, &c. ; 29. Allipoor, magistracy; 23. Alumpoor, pergunnah ; 22. Amdahar, pergunnah ; 26. Ameerpoor, pergunnah; 22. Amritsir, division ; 12, 33. -, district ; 12, 33. Andwa, pergunnah ; 26. Arabia ; 51. Aracan, province ; 44. Arungabad, pergunnah; 20. Arungpoor, pergunnah; 20. Assam, non-regulation province; 15, 26, 52. Assyria, vestiges of; 50. Asudnuggur, pergunnah ; 25. Attia, pergunnah ; 21. Attock, fort ; 35. Auzmutshahee, pergunnah; 17.

Babylon, ruins; 50. Backergunje, district ; 19. , pergunnah maps; 19. Bagasaeer, pergunnah; 18. Bagha, pergunnah; 17. Bahawalpoor, native principality; 31. Bahirbund, pergunnah ; 26. Bahr el Nejf, lake ; 51. Bajitpoor, pergunnah; 25. Balasore, district; 12, 18. -, pergunnah map ; 18. Bamundanga, pergunnah; 26. Bancoorah, district ; 12, 16, 52. , pergunnahs; 16. Bankee, killah; 19. Bankipoor, civil station; 23. Baraset, magistracy ; 23. Bareilly, city; 12, 29.

Barbuksing, pergunnah; 17. Baroche, see Broach; 47. Baruhazaree, pergunnah; 16. Bassim, district ; 12, 43. -, circar ; 12, 43. Baugmarah, pergunnah; 22. Baythulwaddy, circar; 43. Beder, circar ; 12. Beejoynuggur, pergunnah; 25. Beerbhoom, district; 12, 16. -, pergunnahs ; 16, 17. Beermohun, pergunnah; 19. Behar, (former subah of); 12, 15. -, (former subah of) South; 12. , district ; 12, 23. Behinagar, pergunnah; 25. Behroul, pergunnah; 25. Belgaum, collectorate; 12, 47. Belgong, pergunnah; 22. Benares, province; 12, 29. -, district ; 12, 29. -, city ; 29. -, great trunk road ; 15, 29. Bengal, presidency; 15-45. -, distance tables ; 15, 29. -, see Lower Provinces. Berar, government; 12, 43. Berhampoor, cantonment; 25. Bhagulpore, province; 12, 15. -, district ; 12, 15. -, town ; 16. Bheturbund, pergunnah ; 26. Bhootan; 15. Bhoorkundeh, pergunnah; 17. Bhowal, pergunnah ; 20, 21. Bhurtpoor, district ; 12, 39. Bijeragogurh, tehseel; 41. Bikrumpoor, pergunnah; 20. Bilheree-Sleemanabad, pergunnah; 41. Bishenpoor, pergunnah; 16. Black mountain; 35. Bodah, pergunnah; 26. Bograh, district; 12, 24. -, pergunnah maps ; 24, 25. Bokaro ; 52. Bombay, presidency; 46, 52. ——, island; 25, 47. -, fort ; 47. , native town; 47. Booldanah, district; 43. Boozoorg, pergunnah; 20. British Burmah ; 44, 45. Broach, sub-collectorate; 47.



Bugwan, pergunnah; 22. Bundelcund, native principalities ; 40, 52. Bungrora, pergunnah; 19. Bunnoo, district; 11, 31, 33. Burbazoo, pergunnah; 21. Burdakhat, pergunnah ; 18. Burdwan, province ; 12, 16. -, district ; 12, 16, 17. -, pergunnah ; 17. -, pergunnah maps ; 17. Burgee, pergunnah; 41. Burmah, independent state; 15, 44. Burrobilla, pergunnah; 26. Bustar, district; 42. Butasun, pergunnah; 26. Bykunthpoor pergunnah; 20. Bykuntpoor, pergunnah; 26. Cabul, city; 11, 31. Cachar, district; 15. Calcutta, city; 12, 15, 23. Campbellpoor, cantonments; 37. Candeish, collectorate; 46. Cashmere, native state; 12, 38. -, city ; 38. Cawnpore, city; 12, 29. Central Provinces, government; 40. Chacklah, pergunnah; 22. Chandalgarh, see Chunar. Chandpertap, pergunnah; 20. Chandpoor, pergunnah; 25. Cheeroolea, pergunnah; 22. Chingootia, pergunnah; 22. Chittagong, province; 17, 18. -, district ; 17, 18. , station; 18. Chota-Nagpore, non-regulation province; 27. Choteepoor, pergunnah; 17. Chowdogaon, pergunnah; 18. Chowrah, pergunnah ; 24. Chowrassee, pergunnah; 22. Chukla-Bodah, pergunnah; 26. Chukleh-Bonhat, pergunnah; 25. Chumpanugguree, pergunnah; 17. Chumparun, sircar; 24. Chunar, town and fort; 29. Chundrodeep, pergunnah; 19, 20. Chungnuddea, pergunnah; 25. Chur-Mukoondea, pergunnah; 20. Chutteesgurh, province ; 40. Comillah, civil station; 18. Cooch-Behar, non-regulation province; 12, 15, 27. -, district ; 12, 15, 27. Cossyah and Jynteah Hills, district; 15, 26. - and Garrow Hills ; 26. Cutch ; 52.

Cuttack, province; 12, 18, 19, 52. -, district ; 12, 19. -, town; 19. Dacca, province; 19, 20. -, district ; 20. -, city ; 20. , pergunnah maps ; 20. Daling, sub-district; 28. Dantia, pergunnah; 22. Darjeeling, district; 12, 15, 27, 28. Daroor, circar; 12. Debeekote, pergunnah; 24. Dehatta, pergunnah; 25. Delhi, city and cantonments; 33. -, district ; 12, 38. -, great trunk road; 29. Delwarpoor, pergunnah; 25. Deoli, cantonment; 39. Deorah, pergunnah; 25. Dera Ghazee Khan, district; 11, 31, 34. Dera Ismael Khan, district; 11, 31, 33. Derajat, division; 33. Dhanjar, pergunnah; 25. Dharwar, collectorate; 12, 48. Dhawa, pergunnah; 17, 25. Dheyia, pergunnah; 17. Dholpoor; 12. Dinagepoor, district; 12, 15, 24. , pergunnah maps ; 24, 25. Dollace, pergunnah; 18. Dorunda, cantonment; 27. Dowlutabad, circar; 43. Dumoh, district; 12, 41. Dureen-Molliser, pergunnah; 17. Durzeebazoo, pergunnah; 21. Dushazaree, pergunnah; 25. Eastern British Frontier; 15. Echapoor, pergunnah; 20. Edilpoor, pergunnah; 19, 20. Ellichpoor, district; 43. Euphrates, river; 50, 51. Ferozepoor, district; 34, 37. - cantonment; 34. Ferozshuhur, battle of; 32. Frontier, North East; 15. -, Eastern ; 15. Fureedkot, native principality; 37. Fureedpoor, district; 20. , civil station ; 20. Furkhabad, pergunnah; 25. Futtehjungpoor, pergunnah; 19, 24. Futtehpoor, pergunnah; 17, 26. Futteh-singh, pergunnah; 25. Fyzoolapoor, pergunnah; 22. Ganges, country north of; 15.

Ganjam, district; 12, 45.

Garrow Hills; 15. Gawilghur, circar; 12, 43. Gayah (or Gya), city; 23. Gillahbaree, pergunnah; 25. Goalpara, district; 28. Goas, pergunnah; 25. Googaira, see Montgomery; 35. Goorgaon, district; 38. Goordaspoor, district; 33. Gora-barrack, village; 31. Gosulpoor, pergunnah; 41. Goybarree, pergunnah; 26. Great Trunk Road; 15, 29 Guicowar's territories; 47. Gujerat, district ; 36. Gujuru Walla, district ; 34. Gungamandal, pergunnah; 18. Gunkur, pergunnah ; 25. Gurha, pergunnah; 41. Gurhwal, district; 12, 30, 31. Guznobeepoor, pergunnah; 22. Gwalior, native principality; 12, 39. Gysabad, pergunnah; 25. Hattigheesa, pergunnah; 28. Haveleeshur, pergunnah; 22. Havellee, pergunnah; 17. Hazara, district; 31, 35, 36. Hazradee, pergunnah; 21. tuppeh; 21. Hijellee, district ; 17. Hill Tipperah, native principality; 18. Himalaya mountains; 31, 32, 52. Hindole, killah; 28. Hissar, district ; 12, 31, 38. Hogla, pergunnah ; 22. Homnabad, pergunnah; 18. Hoogly, district; 17. Hookmapoor-Kutunga, pergunnah; 17. Hooseynshahee, pergunnah; 21. Hoshiarpoor, district; 34. Hoshungabad, district; 42. Huldoh, pergunnah ; 22. Humeerpoor, district; 30. Hurripoor, tuppeh; 17. Huvelee, pergunnah; 20. Hydrabad, native principality; 12, 43. Inchapokur, pergunnah; 17. India Indian Atlas; 11, 12. Triangulation; 13. General maps; 13, 14. Roads and canals; 14. Railways and Telegraphs; 14. Divisions; 13, 14. Northern; 14. Mountains; 14. Rivers; 14.

Geological Survey; 52

Indore Agency; 39. Indranee, pergunnah; 17. Ishubpoor, pergunnah; 22. Jacobabad, district; 49. , town and cantonments; 49. Jafrabad, pergunnah; 20. Jafurshahee, pergunnah; 21. Jalaon, district; 12. Jamoo, division; 12, 38. Jaulnah, circar; 12, 44. Jawud-Neemuch, district; 40. Jeendh, native state; 37. Jehangeernuggur, pergunnah; 20. Jessore, district; 12, 22. , pergunnah maps; 22. Jeypoor, city; 39. Jeypore, agency; 40, 42, 43. Jhansi, province; 12, 30. -, district ; 12, 30. Jhapartoil, pergunnah; 25. Jhehangeerabad, pergunnah; 17. Jhelum, district; 31, 36, 37. Jhung, district; 11, 31, 35. Joanshahee, pergunnah; 21. Joar-Hooseynpoor, pergunnah; 21. Johanabad, pergunnah; 16. Jowar-Ibrahampoor, pergunnah; 25. Jowas-Ibrahimpoor, pergunnah; 17. Joypoor, pergunnah; 22. Jubbulpore, province; 41. -, district; 41. -, pergunnah maps; 41. Juggurnauth, city; 19. Juhangeerpoor, pergunnah; 24. Julinder, division ; 12, 34. district; 12, 34. Jullalpoor, pergunnah; 20. Jynteea Hills; 15. Kadba, pergunnah; 18. Kagmaree, pergunnah; 21. Kaira, collectorate ; 46. Kakeena, pergunnah; 26. Kalahundy, district; 12, 42. Kamptee, cantonment; 42. Kandeish, see Candeish. Kangore, pergunnah; 24. Kangra, district; 12, 34. Kasheepoor, pergunnah; 25.

Kashmir, see Cashmere. Kasimnuggur, pergunnah; 25. Kattywar, agency; 47. Kazeerhat, pergunnah; 26. Kerbela, town'; 51. Khalara, pergunnah; 25. Khanjole, pergunnah; 25. Khastalook, pergunnah; 25. Khirnee, pergunnah; 17.

# 56



Khoonrpurtap, pergunnah; 25. Khosalpoor, pergunnah; 22. Khulleeajooree, pergunnah; 21. Khundghose, pergunnah; 17. Khundul, pergunnah; 18. Khurael, pergunnah; 24. Khurgaon, pergunnah; 17, 25. Khurroreea, pergunnah; 20. Khyrabad, village; 31. Khyrpoor, native principality; 49. Kirkee, see Poona. Kishennuggur, pergunnah; 22. Kishnaghur, civil station; 22. Kohistan, highland; 36, 37. Koilconda, circar ; 12. Koolbureea, pergunnah; 25. Koolburga, circar ; 12. Koombee, pergunnah; 41. Koondahs, mountains; 46. Koondee, pergunnah; 26. Kooree-Khaee, pergunnah; 21. Koosdah, pergunnah; 22. Kootoobpoor, pergunnah; 17. Kordoho, pergunnah ; 24. Kotaleepara, pergunnah; 19. Kotluh, native principality; 37. Kowlass, circar; 12, 44. Kufa, ruins; 51. Kulliannee, circar; 44. Kullara-Hoseinpoor, pergunnah; 22. Kulseea, native principality; 37. Kumson, province; 30. district; 30. Kundit-Kuraya, tuppeh; 17.

Lahore, battle of; 32. —, division; 12, 31, 33, 34. , district; 12, 31, 33, 34. , city; 12, 34. Larkhana, district; 49. Leia, district; 11, 31, 36, 37. Loodiana, district; 12, 37. Lower Provinces of Bengal; 15-28. Lucknow, province; 12, 30. , district; 12, 30. Lulutpoor, district; 12, 30.

Madhodea, pergunnah; 22. Madras, presidency; 12, 45, 52. Mahableshwar hills; 12, 48. Mahabutpoor, pergunnah; 18. Mahlundee, pergunnah; 25. Mahomudshahee, pergunnah; 22. Mahsood Wuzeeri; 11, 32, 33. Maiker, circar; 12, 43. Mairwara, district; 30. Malabar; 46. Maldah, district; 12, 25.

Maldooar, pergunnah; 25. Malliarah, pergunnah; 16. Malligaon, pergunnah; 25. Mamjooanee, pergunnah; 22. Mandurdeo hills; 48. Mandwee, zillah; 47. Martaban, district; 45. Massoud, town; 51. Maunbhoom, district ; 27. Mehar, pergunnah; 18. Meharkool, pergunnah; 18. Mehur, district; 49. Meshed Ali, town; 51. Mesopotamia; 50, 51. Midnapoor, district; 12, 17, 52. Mirzapoor, district; 12, 29. Mohusan, pergunnah; 25. Moheemshahee, pergunnah; 20. Moheeshurdee, pergunnah; 20. Mohtoor, sanatarium; 40. Mohumdabad, tuppeh; 17. Mokeemabad, pergunnah; 21. Mokimpoor, pergunnah; 20. Moloee, pergunnah; 22 Monghyr, district; 12, 15, 16. , civil station and fort; 16. Monohurshahee, pergunnah; 17. Montgomery, district; 35. Moodgul, circar; 12. Moodkee, battle of; 32. Moolghur, pergunnah; 22. Mooltan, division; 11, 31, 35. —, district; 11, 31, 35. Moorshedabad, district; 12, 25. -, pergunnah maps; 25. -, city ; 25. Moseedah, pergunnah; 24. Mosul, city; 50. Mozuffurgurh, district; 35. Mudnabatee, pergunnah; 24. Muhutpoor, pergunnah; 22. Mullarpoor, pergunnah; 17. Mundlah, district; 41. Muneepoor; 15. Mungulpoor, pergunnah; 25. Munthona, pergunnah; 26. Muttearee, pergunnah ; 22. Mymensing, district: 21. -, pergunnah ; 21. -, pergunnah maps; 21. -, civil station and town; 21. Mysore, native principality; 12. Nabhuh, native state; 37, 38. Naga Hills ; 15. Nagode, city and cantonments; 40. Nagpore, province; 12, 42. -, district; 12, 42. Nazirpoor, pergunnah ; 20.

#### GENERAL INDEX.

Neilgherries, mountains; 12, 46, 52. Nerbudda, district ; 40, 41, 52. -, province; 42. Niffer, ruins; 50. Nimrud, ruins; 50. Nineveh, ruins; 50. Noacolly, district; 18. Nonee, pergunnah; 17. Noornuggur, pergunnah; 18. Noorpoor, pergunnah; 25. North-east Frontier; 15. North-west Frontier; 32. North-west Provinces, lieut. gov.; 29. Nowabad, pergunnah; 18. Nowanuggur, pergunnah; 25. Nowgong, district; 27. Nowshera, district; 49. , town ; 36. Nuddea, district ; 12, 22. -, pergunnah maps; 22. , turuf ; 22. Nuldee, pergunnah; 20, 22. Nuldroog, circar; 44. Nuluhee, pergunnah ; 17. Nurnulla, circar; 12, 43. Nursinghpoor, district; 12, 42. Nuseebshahee, pergunnah; 20. Nusseeroojeeal, pergunnah; 21.

Ookrah, pergunnah; 22. Oomedpoor, pergunnah; 19. Oomrawuttee, district; 12, 43. Oomurpoor, pergunnah; 22. Oorcha, native principality; 30. Orissa (former soubah of); 15, 45, 52. —, province; 18. Oude, government; 12, 31.

Panchnoor, pergunnah; 22. Pandypoor, cantonment; 29. Pangah, pergunnah; 26. Panjrah, pergunnah; 25. Pateekera, pergunnah ; 18. Pateeladuha, pergunnah; 26. Patgram, pergunnah; 26. Patna, province; 12, 23. -, district ; 12, 23. -, city ; 23. Patree, circar; 12, 44. Patturghatta, pergunnah; 28. Patun-Matunpoor, pergunnah; 41. Pegu, province; 44. Peint, principality; 47. Persian Gulf; 51. Peshawur, division; 11, 31, 35. -, district; 11, 81, 36. -, city; 11, 31, 36. Plassey, pergunnah ; 22. Pokhurees, pergunnah; 21.

Poona, city; 48. -, collectorate ; 48. , cantonments; 48. Pooree, district; 12, 19. -, pergunnah map; 19. Poorundurpoor, pergunnah; 17. Poostul, pergunnah; 24. Presidency, province; 22. Prince of Wales island; 51. Pubbia, taluk ; 16. Pubnah, district; 25. Pudra, taluk; 17. Pulladassee, pergunnah; 24. Pulo Penang, island and town; 51. Punagur, pergunnah; 41. Punjab, lieut. government; 31. Purneah, district; 12, 15, 16. Purrainda, circar; 44. Putkabaree, pergunnah; 25. Puttealuh, district; 12, 37, 38. Pyrabund, pergunnah; 26. Pyton, circar; 44. Raedom, pergunnah; 21. Raepore, station; 40. Raiepoor, pergunnah; 17. Raichoor, circar; 12. Rajnugur, pergunnah; 20. Rajpeepla, district ; 47. Rajpoor, pergunnah; 22. Rajpootana, native principalities; 39. Rajshaye, province; 24. -, district ; 25. -, pergunnah ; 25. Ramchunderpoor, pergunnah; 22. Ramgurh, district; 41. Rampoor, native principality; 30. Rampoor-Bauleah, city; 25. Ranchee, civil station; 27. Raneehattee, pergunnah; 17. Rangdea, pergunnah; 22. Rawul Pindi, division; 12, 31, 36, 37. -, district; 31, 36. -, cantonment; 37. Rewa Caunta, agency; 47. Rewah, native principality; 12, 40. Road, Great Trunk; 15, 29. Rohilcund, province; 29. Rohree, district; 49. Rohtuk, district; 38. Route map, Constantinople to India; 49. Roy Bareilly, province; 31. -, district; 31. -, city; 31. Rufeanuggur, pergunnah; 20. Run-Bhowal, pergunnah; 21. Rungpoor, district; 12, 15, 26. , pergunnah maps; 26. Rutnagherry, collectorate; 11, 48.



Sabik-Molliser, pergunnah; 17. Saestanuggur, pergunnah; 22. Sahaoojul, pergunnah; 22. Saharjorah, pergunnah; 16. Sahib Gunge (Gayah), city; 23. Saidpoor, pergunnah; 22. Salbaree, pergunnah; 25. Sarun, district; 24. -, sircar; 24. Saruth Deoghur, tuppeh; 16. Satsikka, tuppeh; 21. Sattara, collectorate; 12, 48. Saugor, district; 12, 40, 41. -, city, &c. ; 41. Sautsoika, pergunnah; 17. Sealkote, district; 12, 33. Seebpoor (Seebsagur), district; 27. Sehora, pergunnah; 41. Selamiyeh, ruins; 50. Selimabad, pergunnah; 19, 20, 22. Senpaharee, pergunnah; 17. Seonee, district; 41. Seraeel, pergunnah; 18. Serampoor, town; 17. Shahabad, pergunnah; 17. , district ; 24. Shahallumpoor, pergunnah; 17. Shahazadpoor, pergunnah; 17. Shahosh, pergunnah ; 22. Shahpoor, district; 31, 36, 37. Shahazadpoor, pergunnah; 16. Shaistanuggur, pergunnah; 20. Shatoir, pergunnah ; 20. Sheopoor, pergunnah; 17. Sherghur, pergunnah; 17. Sherpoor, pergunnah; 25. Sheyrpoor, pergunnah; 21. Shikarpoor, district ; 49. Sholapoor, sub-collectorate; 12, 44, 48. Shooshung, pergunnah; 21. Shumushkhanee, pergunnah; 25. Shwaygeen, district; 45, 52. Sikkim, British; 15, 27, 28. Sikrol, cantonment; 29. Silchar, civil station and cantonment.; 20. Simla, district; 12, 37. Sinde, province; 49, 52. Sind Saugor Doab; 36, 37. Singdha, tuppeh; 21. Singoreghur-Kuttungee, pergunnah; 41. Sobraon, battle of; 32 Sohagpoor, district; 41. Sonargaon, pergunnah; 20. Sonthal, pergunnahs; 15, 16, 17. Sooltanoojial, pergunnah; 25. Sooltanpoor, pergunnah; 20, 22, 25. -, civil station ; 31.

Soonpoor, pergunnah; 41. Sreenuggur, pergunnah; 22. Sumurshahee, pergunnah; 17. Sunderbuns, district; 12, 19, 22. Suntosh, pergunnah; 24. Surat, collectorate; 46. Surhurmankole, pergunnah; 25. Surhutta, pergunnah; 25. Suroobsing, pergunnah; 17. Surooppoor, pergunnah; 25, 26. Sushbeer, pergunnah; 24. Sutlej River, campaigns on the; 32. , upper basin; 51. Sylhet, district; 15, 21. Synbhoom, pergunnah; 17. Syudpoor, pergunnah; 19, 20. Tajpoor, pergunnah ; 25. Talcheer, killah; 12, 28, 52. Tannah, collectorate; 47. Tea plantations; 32. Tehree, native principality; 30. Teleehatee, pergunnah; 20. Tenasserim, province; 45. Tepah, pergunnah; 26. Thunnesir, district; 37, 38. Tibet; 31, 51, 52. Tigris, river; 50, 51. Tipperah, district; 18. -, pergunnahs ; 18. -. See Hill Tipperah. Tirhoot, district; 12, 24. Tonk, city; 39, 51. native principality ; 51. Toollunder, tuppeh; 21. Tora, pergunnah; 18. Turkestan; 49, 50. Turuf-Nuddeah; 22. Twenty-four-Pergunnahs, district; 12, 22, Ž3**.** Ugrore, village; 35. Umballa, division; 37. -, district ; 38. -, city ; 38. Umbeeka-Raiepoor, pergunnah; 17. Umdhureh, pergunnah; 17. Ungool, killah ; 28. Upper Godavery, district; 42. Woon, district ; 43. Wurdah, district; 42. Wynaad, district; 12, 46. Yoosufzai; 31.

Zynoojal, pergunnah; 17.



LONDON : Printed by GEORGE E. EYEE and WILLIAM SPOTTISWOODE, Printers to the Queen's most Excellent Majesty. For Her Majesty's Stationery Office. [P. 438-1000-5/70.]

•

• .

•

۲

,



`